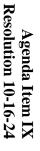
### Transportation Improvement Program

### Clark County 2017-2020

Prepared by Southwest Washington Regional Transportation Council P.O. Box 1366 Vancouver, Washington 98666-1366

October 2016







# **STAFF REPORT/RESOLUTION**

SUBJECT:	DATE:	FROM:	То:
2017-2020 Transportation Improvement Program, Resolution 10-16-24	September 27, 2016	Matt Ransom, Executive Director	Southwest Washington Regional Transportation Council Board of Directors

## AT A GLANCE - ACTION

million, including approximately \$96.3 million in federal transportation funding. requirements. The TIP programs regionally significant projects totaling approximately \$219.3 Transportation Advisory Committee (RTAC). The TIP was developed in accordance with federal The purpose of this resolution is to seek RTC Board adoption of the 2017-2020 Transportation Improvement Program (TIP). The recommended action was endorsed by the Regional

### INTRODUCTION

requirements for the TIP are established in federal surface transportation legislation. develop a financially constrained regional Transportation Improvement Program (TIP). The As the Metropolitan Planning Organization for the Clark County region, RTC is required to

the October 2016 RTC Board materials and printed copies will be available at the October RTC Board meeting. The Full Draft of the 2017-2020 Transportation Improvement Program is provided on line within

significant transportation projects and indicates commitment for funding on these projects. recommendations (e.g. preservation, maintenance, safety, etc.). made in the Regional Transportation Plan (RTP) or are developed from a more general series of Projects programmed in the TIP are drawn either directly from specific project recommendations The 2017-2020 Transportation Improvement Program is a four-year program of regionally

In September, the Regional Transportation Advisory Committee (RTAC) reviewed the draft receive authorization for the use of federal transportation funds. State Transportation Improvement Program (STIP). RTC Board of Directors. In January, the 2017-2020 regional TIP becomes part of the 2017-2020 2017-2020 Transportation Improvement Program (TIP) and has recommended adoption by the Projects must be listed in the STIP to

## PROJECT REVIEW

many of the projects programmed in the TIP are selected for funding through other processes. consistent with the Regional Transportation Plan (RTP), air quality requirement, No matter the source of funding, RTC staff reviews all projects to ensure that each project is While some of the projects programmed in the TIP are selected for funding by the RTC Board, local

comprehensive plans, financially constrained, provide a reasonable timeline, and with other state and federal requirements.

# 2017-2020 TRANSPORTATION IMPROVEMENT PROGRAM ADOPTION

following actions: Adoption of the 2017-2020 Transportation Improvement Program (TIP) will include the

- approximately \$96.3 million in federal transportation funding Programs regionally significant projects totaling approximately \$219.3 million, including
- limits. and can proceed towards implementation, within statewide management of obligation The first two years of projects programmed in the TIP are considered selected projects
- applicable federal requirements. Certification that the RTC planning process is being carried out in accordance with all
- that a 30-day public comment period was provided The TIP development process meets federal public participation requirements and
- All projects proposed for Federal Highway Administration (FHWA) and Federal available within a program year. Transit Administration (FTA) funding do not exceed the proposed funding levels
- TIP consistency with the Regional Transportation Plan, Congestion Management and Conformity Guidelines. Process, Clean Air Act as amended, the Air Quality State Implementation Plan,

## POLICY IMPLICATION

significant transportation projects in the Clark County region. Projects programmed in the TIP are consistent with state and federal requirements, and assist the region in implementing the overall long-range Regional Transportation Plan (RTP). The 2017-2020 Transportation Improvement Program (TIP) is a four-year program of regionally

## **BUDGET IMPLICATION**

investment over the next four years within the Clark County, Washington region. regionally significant projects, representing Approval of the 2017-2020 Transportation approximately \$219.3 million in transportation Improvement Program (TIP) will program 69

## ACTION REQUESTED

Adoption of Resolution 10-16-24 "2017-2020 Transportation Improvement Program."

by the Southwest Washington Regional Transportation Council. ADOPTED this 4th day of October 2016,

SOUTHWEST WASHINGTON REGIONAL TRANSPORTATION COUNCIL

ach uluman

Jack Burkman Chair of the Board

Attachment

ATTEST:

2

Matt Ransom Executive Director

20161004RTCB\_Resol101624\_2017TIP.docx

### Background

**Clark County Skamania County** Klickitat County **City of Vancouver City of Camas City of Washougal** City of Battle Ground **City of Ridgefield City of La Center Town of Yacolt City of Stevenson City of North Bonneville City of White Salmon** City of Bingen **City of Goldendale** C-TRAN Washington DOT Port of Vancouver Port of Camas-Washougal Port of Ridgefield Port of Skamania County Port of Klickitat Metro Oregon DOT 14th Legislative District 17th Legislative District 18th Legislative District 20th Legislative District 49th Legislative District



### 2017-2020 Transportation Improvement Program

**Clark County, Washington** 

Published: August 2016

### Southwest Washington Regional Transportation Council

Street Address 1300 Franklin Street Vancouver, WA 98660 Mailing Address P.O. Box 1366 Vancouver, WA 98666-1366

Phone: 360-397-6067

Fax: 360-397-6132

http://www.rtc.wa.gov

Preparation of this document was funded by grants from the Washington State Department of Transportation (WSDOT), U.S. Department of Transportation (Federal Highways Administration and Federal Transit Administration), and local funds from RTC member jurisdictions.

### **Title VI Compliance**

The Southwest Washington Regional Transportation Council (RTC) assures that no person shall, on the grounds of race, color, national origin, or sex as provided by Title VI of the Civil Rights Act of 1964 and the Civil Rights Restoration Act of 1987 (P.L. 100.259), be excluded from participation in, be denied the benefits of, or be otherwise subjected to discrimination under any program or activity. RTC further assures that every effort will be made to ensure nondiscrimination in all of its programs and activities, whether or not those programs and activities are federally funded.

### Americans with Disabilities Act (ADA) Information



Materials can be provided in alternative formats by contacting the Southwest Washington Regional Transportation Council (RTC).

360-397-6067 or <u>info@rtc.wa.gov</u>. Relay Service: #711 or (800) 833-6388

### Table of Contents

Background	i
TIP Adoption Resolution	i
Title Page	v
2017-2020 Transportation Improvement Program	V
Table of Contents	vii
Southwest Washington Regional Transportation Council Membership	x
Location of Clark County	xi
Chapter 1: Introduction	1
BACKGROUND AND PURPOSE	1
TIP DEVELOPMENT	2
Process	2
Regional Project Development Process	
Coordination with adjacent MPOs	4
Public Involvement Process	4
TIP Administration	5
Transportation Alternatives Program (TAP) Process	7
MPO CERTIFICATION STATEMENTS	8
CONSISTENCY WITH REGIONAL TRANSPORTATION PLAN	9
CONSISTENCY WITH CONGESTION MANAGEMENT PROCESS	9
CONSISTENCY WITH AIR QUALITY STATE IMPLEMENTATION PLAN (SIP)	
Introduction	
Air Quality Status	
Applicable State Implementation Plan	
Air Quality Coordination	
On-Road Emission Reduction Strategies	
Chapter 2: Financial Plan and Resources	

INTRODUCTION	
Assumptions	
Operation and Maintenance Cost	
DESCRIPTION OF REVENUE SOURCES	
FEDERAL	
STATE	
LOCAL	
PROJECT SELECTION	
FINANCIAL FEASIBILITY	
Chapter 3: 2017-2020 Funding Secured Projects	
INTRODUCTION	
Program Summary	
STIP Project Information	
APPENDICES	
APPENDIX A: Major Project List	
Introduction	
APPENDIX B: CMAQ Air Quality Projects	
Introduction	
APPENDIX C: Public Comments	
Introduction	
APPENDIX D: 2017-2020 TIP Project Analysis	
Introduction	
Projects by Type	

### List of Figures and Tables

Figure 1: Location of Clark County, Washington	xi
Figure 2: Transportation Boundaries	
Figure 3: TIP Development Process	
Figure 4: Regional Project Development Process	
Figure 5: Percentage of Projects by Project Type (Total Projects 62)	
Figure 6: Percentage of Dollars Programmed by Project Type (Total Programmed \$194.6 million)	
Figure 7: Project Location by Project Type	

### List of Tables

Table 1: 2017-2020 Financial Feasibility Summary	24
Table 2: 2017 Summary	
Table 3: 2018 Summary	
Table 4: 2019 Summary	
Table 5: 2020 Summary	
Table 6: Major Projects from 2016-2019 TIP That Were Implemented (Obligated)	109
Table 7: Major Projects from 2016-2019 TIP That Were Delayed	
Table 8: Federally Funded Pedestrian and Bicycle Project from the 2016-2019 TIP That Were Obligated	
Table 9: CMAQ Air Quality Project Status	
Table 10: Public Comments	
Table 11: Projects by Type	

### Southwest Washington Regional Transportation Council Membership

### **RTC Member Jurisdictions**

Clark County	City of La Center	Port of Ridgefield
Klickitat County	City of White Salmon	Port of Camas/Washougal
Skamania County	City of Bingen	Port of Klickitat
City of Vancouver	City of Goldendale	Port of Skamania County
City of Camas	City of Stevenson	C-TRAN
City of Washougal	City of North Bonneville	Washington State Department of Transportation
City of Battle Ground	Town of Yacolt	Oregon Department of Transportation
City of Ridgefield	Port of Vancouver	Metro

### **RTC Board of Directors**

Marc Boldt	Clark County Councilor
Jack Burkman (Chair)	Vancouver Council Member
Shirley Craddick	Metro Councilor, Portland, Oregon
Paul Greenlee	Washougal City Council Member (Cities East Representative)
Jeff Hamm	C-TRAN Ececutive Director/CEO
James Herman	Port of Klickitat Commissioner (Klickitat County Representative)
Anne McEnerny-Ogle	Vancouver City Council Member
Doug McKenzie	Skamania County Commissioner (Skamania County Representative)
Jerry Oliver	Port of Vancouver Commissioner (Port Representative)
Julie Olson	Clark County Councilor
Ron Onslow	Ridgefield Mayor (Cities North Representative)
Jeanne Stewart (Vice-Chair)	Clark County Councilor
Kris Strickler	WSDOT Southest Region Administrator
Rian Windsheimer	Oregon Department of Transportation, Region 1 Manager
Senate & House Members (15 Non-Voting)	Washington State Legislative Districts 14, 17, 18, 20, and 49
Matt Ransom (Secretary/Treasurer)	RTC Executive Director

Gary Albrecht	Clark County	Colleen Kuhn	Human Services Council
Jim Carothers	City of Camas	Chris Malone	City of Vancouver
Rob Charles	City of Washougal	Chris Myers	Metro
Jim Hagar	Port of Vancouver	Patrick Sweeney	City of Vancouver
Roger Hanson	C-TRAN	Michael Williams	WSDOT
Mark Herceg	City of Battle Ground	Susan Wilson	Clark County
Bryan Kast	City of Ridgefield	Tim Wilson	ODOT
Matt Ransom (Chair)	RTC	_	

### **Regional Transportation Advisory Committee (RTAC)**


### **Location of Clark County**

Southwest Washington Regional Transportation Council (RTC) is the Metropolitan Planning Organization (MPO) for Clark County, Washington. Clark County is located in the southwestern part of Washington State on the Columbia River, approximately 70 miles from the Pacific Ocean. The Columbia River forms the western and southern boundaries of the County. Urban Clark County is part of the northeast quadrant of the Portland, Oregon metropolitan area.



Figure 1: Location of Clark County, Washington





### **Chapter 1: Introduction**

### **BACKGROUND AND PURPOSE**

The Transportation Improvement Program is composed of transportation projects, to be implemented in the next four years that address the regional transportation system needs within Clark County, Washington. Only regionally significant projects that plan to obligate funds within the next four years are included in the TIP. If a project has already obligated funds, will obligate funds after four years, or if funds are not secured, the project is not included in the TIP. The TIP includes a priority list of projects to be carried out in each of the next four years and a financial plan that demonstrates how it can be implemented. The purpose of the TIP is to demonstrate that available transportation resources are being used to implement the region's long range transportation plan.

A Transportation Improvement Program must be developed for each metropolitan area by the Metropolitan Planning Organization (MPO) in cooperation with the State and transit operators. The Southwest Washington Regional Transportation Council (RTC) is the federally designated MPO for the Clark County, Washington region. RTC is the lead agency for transportation planning and decision-making for the region. The TIP is generally prepared each year, but must be updated at least every four years. The TIP process is used to determine which projects from the Regional Transportation Plan will be given funding priority year by year.

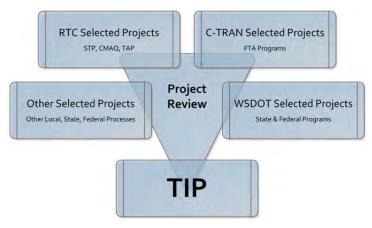
### **TIP DEVELOPMENT**

### **Process**

The RTC Transportation Improvement Program is a product of the regional transportation planning process, which is conducted cooperatively by RTC, the Washington State Department of Transportation, local general-purpose governments, and C-TRAN. Although federal transportation revenues are prioritized through federal, state, and regional processes, all projects are programmed through the regional decision making process. No matter the source of funding, RTC reviews all project to ensure the following before programming the project in the TIP

- Consistency with Regional Transportation Plan
- Air Quality Conformity
- Consistency with local comprehensive plans
- Consistency with other federal and state requirements
- Funds are reasonably expected to be available
- Reasonable timeline for project implementation

### Figure 3: TIP Development Process



A Draft Transportation Programming Guidebook has been developed and is available from the RTC website as a resource document for local agencies in the region. The Guidebook provides member agencies background information, policies, and procedures for the development of the region's Transportation Improvement Program.

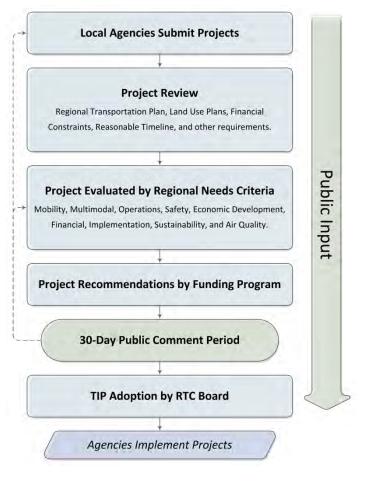
### **Regional Project Development Process**

RTC, in consultation with member agencies, is responsible for selecting project for the regional allocation of federal highway funds. This includes the regional allocation of Surface Transportation Program (STP), Congestion Mitigation and Air Quality (CMAQ), and Transportation Alternatives Program (TAP) funds.

The overall regional project development process approach is founded on the current federal transportation reauthorization act. The Regional Transportation Plan is utilized as the framework plan, system needs analyses are incorporated, projects are evaluated and prioritized against a set of criteria, and funding resources are identified to meet project needs.

At the regional level, the needs criteria are intermodal/multimodal and address project funding across federal funding categories. The criteria support the implementation of the Congestion Management Process. The needs criteria reflect the system performance goals and measures from the Regional Transportation Plan. The wider range of criteria includes Mobility, Multimodal, Safety, Economic Development, Financial/Implementation, and Sustainability/Air Quality. Funding flexibility is addressed to identify funding resources to meet project needs. Generally, funds are not transferred between funding sources at the regional level.

### Figure 4: Regional Project Development Process



### **Coordination with adjacent MPOs**

Clark County, Washington forms part of the Portland-Vancouver metropolitan area, the remainder of the metropolitan area being in the state of Oregon. Coordination and cooperation in transportation planning activities between the two states are afforded by cross-representation on transportation technical and policy committees and by coordination in the development of the Regional Transportation Plan, Transportation Improvement Program, and Unified Planning Work Program.

### **Public Involvement Process**



RTC is committed to a public involvement process that is proactive, supports early and continuous participation, provides timely information, reasonable public notice and time for public review, public access, makes information available on Web, and uses visualization techniques. In addition, RTC holds and attends meetings and considers public suggestions and recommendations received during the development process. The process for updating and amending the TIP is directed by procedures contained in RTC's Public Participation Plan.

Federal transit and highway planning regulations governing the metropolitan planning process require RTC to include a public participation process when developing the Transportation Improvement Program. The Federal Transit Administration also requires that RTC's public participation requirements associated with the development of the Program of Projects (POP) for Section 5307 must meet certain requirements. The Transportation Improvement Program and Public Participation Plan satisfy the public participation requirements for the POP. Public notices of public involvement activities and times established for public review and comment on the TIP state that they satisfy the POP requirements of the Section 5307 program.



The TIP is also developed from the adopted local transportation improvement programs compiled annually by each agency. As required, each local agency conducts a public involvement process in the development and review of their local TIP. These processes vary by jurisdiction, but all culminate in a formal public hearing prior to adoption by the local governing boards. While the individual local TIPs have included a public involvement process, RTC continues this public involvement process for the TIP as outlined in RTC's Public Participation Plan.

Citizens and appropriate parties were provided a reasonable opportunity to comment on the TIP through a public involvement process. A TIP public comment period lasting from August 31, 2016 until October 4, 2016 was provided. The draft TIP document and project information was made available during the public

comment period. Notices of the opportunity to comment on the TIP were distributed to the local media, neighborhoods, and other interested parties. News releases and other TIP information were made available on the RTC Website. From June 2016 through October 2016, public discussions of the TIP were held during public meetings of the RTC Board of Directors, RTAC (technical committee), and other public outreach efforts. Public comments received during the comment period will be compiled and addressed in the appendices for the Transportation Improvement Program.

### **TIP Administration**

Occasionally changes need to be made to the TIP following its adoption. Federal regulations permit changes to the TIP if the procedures for doing so are consistent with federal requirement. Changes can include project cost adjustment, scope changes, addition of projects, and more. When a change is requested it will be identified as an Update, Administrative Modification, or TIP Amendment. The process for incorporating the change into the TIP differs by the type of change and the regional action that is required. Changes to the TIP can be submitted monthly between December and September. Written requests for changes to the TIP are due to RTC eight days prior to the Third Friday of each month; which is usually the second Thursday.

Updates do not substantially change a project and can be handled administratively by RTC Staff. Administrative Modifications are moderate changes that require approval from the RTC Executive Director. Amendments are substantial changes to projects that require action from the RTC Board of Directors.

RTC's TIP administration processes will be carried out through RTAC and RTC Board meetings, consistent with the Public Participation Plan. It is important to note that in some cases the RTC TIP administration process may differ from that of the State. These TIP Administration processes are further explained and procedures are outlined below:

### **TIP Administration Process**

The TIP Administrative Modification and Amendment process includes the following steps:

- 1. Project sponsor submits written request to RTC for change, including submitting a modified State Transportation Improvement Program (STIP) record within the online STIP database. The written request should provide sufficient detail to understand the requested change and reason for change.
- 2. RTC staff reviews request to ensure that all needed information is provided and determines the type of action that is required. The request is also reviewed for financial feasibility, air quality conformity, consistency with the RTP and other state and federal requirements, etc.

- **3.** Administrative Modifications and Amendments are posted on the RTC website: (http://rtc.wa.gov/programs/tip/amendments).
- **4.** If request is an Administrative Modification, the RTC Executive Director takes action. If approved, staff will change the regional TIP and submit the change to WSDOT for inclusion in the STIP. RTAC is notified of the Administrative Modification.
- **5.** If request is an Amendment, RTAC reviews the change and makes a recommendation to the RTC Board. If the RTC Board approves the change, staff will change the regional TIP and submit the change to WSDOT for inclusion in the STIP.
- 6. Once Administrative Modifications and Amendments are submitted to WSDOT, they are reviewed by WSDOT staff, approved by the Governor's representative, and receive final approval by FHWA and FTA.

### **Updates**

Updates do not substantially change a project and do not require the TIP to be changed. This could include the following:

- Moving a project within the four years of the TIP.
- Changes in federal funding source(s).
- Adjustment in a project's funding to meet award of contract.
- Moving selected dollars back to next project phase (Preliminary Engineering to Right-of-Way or Right-of-Way to Construction).

### **Administrative Modification**

Projects that meet the following conditions can be administratively modified into the TIP at the discretion of the RTC Executive Director.

- Revision to lead agency.
- Adding a prior phase of a project not previously authorized.
- Changes or errors in project information.



- Changes in federal funding amounts less than \$3 million (STIP Amendment required if change to total program amount is greater than 30%).
- Addition of federal aid project or project phase that has approval from granting agency and does not exceed \$3 million in federal funding (STIP Amendment Required).
- Deletion of project (STIP Amendment Required).
- Restoration of project to the TIP that was included in a previous version of the TIP (STIP Amendment Required).

### Amendments


Projects that meet the following conditions will require an amendment and approval from the RTC Board of Directors:

- Adding a new project, future project phase, or funding amount greater than \$3 million in federal funding.
- Adding a regionally selected project or adding regionally selected federal funds to a project.
- Major scope changes.
- Changes to a project that affects air quality conformity.
- Changes to project's total programming amount that exceeds \$3 million.

### **Transportation Alternatives Program (TAP) Process**

The TAP funds are allocated to RTC for the Clark, Skamania, and Klickitat County region, with varying amounts being allocated to U.S. Census defined urban and rural areas. The TAP program is used for community improvements such as pedestrian and bicycle facilities, viewing areas, and other qualifying activities.

Selection of TAP projects is accomplished through the regional planning process and generally begins in the spring of each odd year (2017, 2019, etc.). The process includes the following steps: 1) Call for projects, 2) Applications received by deadline, 3) Evaluation of projects using regional criteria, 4) RTAC recommends a ranked list of projects for funding, and 5) RTC Board selects and programs a list of projects for funding.



### **MPO CERTIFICATION STATEMENTS**

The transportation planning process carried out by the Southwest Washington Regional Transportation Council (RTC), as the MPO for the Washington portion of the Portland-Vancouver Metropolitan Area, is certified for funding under FHWA programs and for planning, operating, and capital assistance under FTA programs. The Washington State Governor designated RTC as the MPO, on July 8, 1992.

In accordance with 23 CFR Part 450, §450.334, the Washington State Department of Transportation (WSDOT) and the Southwest Washington Regional Transportation Council (RTC), Metropolitan Planning Organization (MPO) for the Washington portion of the Portland-Vancouver Metropolitan Planning Area (MPA), hereby certify that the metropolitan transportation planning process is being carried out in accordance with all applicable requirements including:

- 1. 23 U.S.C. 134, 49 U.S.C. 5303, and this subpart;
- 2. In nonattainment and maintenance areas, sections 174 and 176 (c) and (d) of the Clean Air Act, as amended (42 U.S.C. 7504, 7506 (c) and (d)) and 40 CFR part 93;
- 3. Title VI of the Civil Rights Act of 1964, as amended (42 U.S.C. 2000d-1) and 49 CFR part 21;
- 4. 49 U.S.C. 5332, prohibiting discrimination on the basis of race, color, creed, national origin, sex, or age in employment or business opportunity;
- 5. Section 1101(b) of the SAFETEA-LU (Pub. L. 109-59) and 49 CFR part 26 regarding the involvement of disadvantaged business enterprises in USDOT funded projects;
- 6. 23 CFR part 230, regarding the implementation of an equal employment opportunity program on Federal and Federal-aid highway construction contracts;
- 7. The provisions of the Americans with Disabilities Act of 1990 (42 U.S.C. 12101 et seq.) and 49 CFR parts 27, 37, 38, and 28 CFR Part 35;
- 8. The Older Americans Act, as amended (42 U.S.C. 6101), prohibiting discrimination on the basis of age in programs or activities receiving Federal financial assistance;
- 9. Section 324 of title 23 U.S.C. regarding the prohibition of discrimination based on gender; and
- 10. Section 504 of the Rehabilitation Act of 1973 (29 U.S.C. 794) and 49 CFR part 27 regarding discrimination against individuals with disabilities.
- 11. Uniform Administrative Requirements, Cost Principles, and Audit Requirements for Federal Awards (2 CFR part 200).
- 12. USDOT and WSDOT supplemental fiscal directives regarding Indirect Cost Proposals.

### **CONSISTENCY WITH REGIONAL TRANSPORTATION PLAN**

The Regional Transportation Plan (RTP) identifies and recommends highway, transit, and other transportation related improvements needed to ensure an adequate level of mobility for Clark County. Projects included in the Transportation Improvement Program (TIP) are drawn either directly from specific recommendations made in the Regional Transportation



Plan, or developed from a more general series of recommendations (e.g. preservation and maintenance of transportation facilities, traffic safety improvements, facilities for bicycles and pedestrians, system management, demand management, etc.). The project-sponsoring agencies develop specific project proposals which are consistent with the RTP recommendations.

Only projects consistent with RTP are included in the TIP as required by federal law. This means that even fully funded projects would be excluded from the TIP if they were inconsistent with the RTP. Projects are reviewed for consistency with the RTP, as they are considered for inclusion or amendment into the TIP.

### **CONSISTENCY WITH CONGESTION MANAGEMENT PROCESS**

The Congestion Management Process (CMP) is a federal transportation planning requirement. The purpose of the Congestion Management Process is to apply strategies that can improve transportation system performance and reliability. The Congestion Management Process provides accurate, up-to-date information on transportation system performance. Overall, the Congestion Management Process supports the long-term transportation goals and objectives as contained in the Regional Transportation Plan.

RTC prepares an annual monitoring report for the Congestion Management Process. The Congestion Management Process monitoring report addresses travel time, speed, vehicle occupancy, intersection delay, transit, mode choice, and other performance measures. The annual report serves as a tool for monitoring the region's traffic congestion and provides information to help guide the investment of transportation funds.



### CONSISTENCY WITH AIR QUALITY STATE IMPLEMENTATION PLAN (SIP)

### Introduction

Required under the Federal Clean Air Act, the State Implementation Plan (SIP) provides a blueprint for how areas will attain and maintain the National Ambient Air Quality Standards (NAAQS). Demonstrating that the RTP and the TIP conform to the

SIP is required by the Federal Clean Air Act, the Moving Ahead for Progress in the 21st Century (MAP-21), and the Clean Air Washington Act. Positive conformity findings allow the region to proceed with implementation of transportation projects in a timely manner.

For regions that are designated as nonattainment or maintenance areas, transportation conformity is a mechanism for ensuring that transportation activities, plans, programs and projects are reviewed and evaluated for their impacts on air quality prior to funding or approval. The intent of transportation conformity is to ensure that new projects, programs, and plans do not impede an area from meeting and maintaining air quality standards. Specifically, regional transportation plans, improvement programs, and projects may not cause or contribute to new violations, exacerbate existing violations, or interfere with the timely attainment of air quality standards.

On March 15, 1991, the U.S. Environmental Protection Agency designated the urban area of the Vancouver portion of the Portland- Vancouver Interstate Air Quality Maintenance Area as a Marginal non-attainment area for the 1-hour ozone (O3) NAAQS and a Moderate carbon monoxide (CO) non-attainment area. This action was taken in accordance with Section 107 of the Federal Clean Air Act as amended in 1990.

The Southwest Clean Air Agency (SWCAA) developed, as supplements to the State Implementation Plan, two Maintenance Plans; one for Carbon Monoxide (CO) and another for Ozone (O3). In October 1996, the Carbon Monoxide Maintenance Plan

and in April 1997, the Ozone Maintenance Plan were approved by the Environmental Protection Agency (EPA). Mobile source strategies contained in the Maintenance Plans were endorsed for implementation by the RTC Board of Directors (Resolution 02-96-04).





### **Air Quality Status**

Under both the 1997 and 2008 8-hour ozone NAAQS, the Vancouver/Portland Air Quality Maintenance Area (AQMA) was designated "attainment." As of the revocation of the 1-hour ozone NAAQS on June 15, 2005, regional emissions analyses for ozone precursors in the Plan (RTP) and Program (TIP) were not required.

The Vancouver AQMA was redesignated to attainment for the CO NAAQS with an approved 10-year maintenance plan in 1996. In January 2007, the Southwest



Clean Air Agency submitted a Limited Maintenance Plan (LMP) for CO to the Environmental Protection Agency for the second 10-year perod. The EPA approved this LMP the following year. Based on the population growth assumptions contained in the Vancouver Limited Maintenance Plan (LMP) and the LMP's technical analysis of emissions from the on-road transportation sector, it was concluded that the area would continue to maintain CO standards.

As of October 21, 2016, the Vancouver AQMA successfully completed the 20-year "maintenance" period and is no longer required to make a conformity determination.

### **Applicable State Implementation Plan**

The latest approved SIP for the Vancouver Air Quality Maintenance Area is the second 10-Year Limited Maintenance Plan for Carbon Monoxide approved by the EPA (73 FR 36439; June 27, 2008). On November 19, 2007, EPA published a Federal Register notice of the adequacy of the CO Limited Maintenance Plan for conformity purposes. Despite successful conclusion of the 20-year maintenance period, the control measures in the approved SIPs remain in place.



### **Air Quality Coordination**

Although it is not mandatory, RTC will continue to coordinate and cooperate with air quality consultation agencies (Washington State Department of Ecology, EPA, FHWA, FTA, WSDOT, and SWCAA) when needed on any new regulatory and technical requirements that may affect the AQMA as well as emerging issues related to air quality and transportation. RTC will consult with the agencies, as requested, in the review, update, testing, and use of the Motor Vehicle Emissions Simulator emissions model to ensure accuracy and validity of model inputs for the Clark County region and consistency with state and federal guidance.

### **On-Road Emission Reduction Strategies**

The State Implementation Plan (SIP) for Washington State includes an enhanced I/M vehicle emissions testing program for the Vancouver portion of the Portland-Vancouver Air Quality Maintenance Area. Washington's vehicle emission inspection program was added to the Vancouver urban area in 1993 and expanded to Brush Prairie, Battle Ground, Ridgefield and La Center in 1997.

Although not required as TCM's, there are plans for improved public transit and transit facilities. Additional efforts that contribute to emissions reductions include the 2006 Commute Trip Reduction (CTR) Efficiency Act that replaced the 1991 CTR Act. The CTR program calls for reduction of single occupant vehicle travel by major employers in the affected Urban Growth Areas of Clark County. As required by the CTR Efficiency Act, the RTC Board of Directors adopted RTC's Regional CTR Plan and local CTR Plans for Vancouver, Camas, Washougal and unincorporated Clark County in early October 2007 (Resolution 10-07-21). Vancouver has also voluntarily implementing a variety of local programs and promotions to encourage commute trip reduction for non-CTR employers.



### **Chapter 2: Financial Plan and Resources**

### INTRODUCTION

Federal rules require that Transportation Improvement Programs (TIP) prepared by MPOs include a financial plan that demonstrates that the program is financially realistic for each year of the TIP. The MPO, public transit agencies, and State cooperatively develop estimates of funds that are reasonably expected to be available to support program implementation. These estimates are then used by RTC to ensure that projects identified in the TIP can be funded within the anticipated revenue stream. This Chapter contains the financial plan including a description of assumptions and revenue sources available for transportation projects in the Transportation Improvement Program.

It is important to note that although the information presented in the financial plan covers sources of revenue and expenditures on all transportation projects, only the projects that are federally funded or regionally significant are specifically listed in the TIP.

The TIP is financially constrained, meaning that the amount of funding programmed does not exceed the amount of funding estimated to be available. All projects programmed in the TIP are considered to have a reasonable expectation of being fully funded, even if funding is outside of the four-year TIP program period.

### Assumptions

Projects programmed in the Transportation Improvement Program (TIP) reflect costs in year of expenditure dollars. The financial plan assumes that 100 percent of federal allocations will be available. For funding sources with a regional allocation (Section 5307, CMAQ, STP) the number of dollars available is based on the previous allocations or estimates produced by the Washington State Department of Transportation. For State or Federal selected funding sources, the regional total is assumed to be equal to the total of projects selected by the Washington State Department of Transportation.

### **Operation and Maintenance Cost**

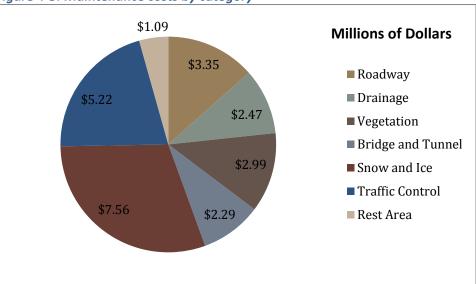
Maintenance and preservation costs for state and local agencies are being estimated based on historical data from the WSDOT Finance Division and the Southwest Region.

Maintenance can cost 4 to 8 times more when deferred.

Before consideration can be given to system expansion, the region needs to ensure that sufficient money is available to adequately maintain, preserve and operate the transportation system already in existence. It costs, on average, \$64.2 million annually to maintain and operate the roadway system in Clark County.

In 2007, WSDOT reported on maintenance costs for the state highway system. The WSDOT analysis showed that in 2007 State highway maintenance costs about \$27.97 per registered vehicle per year.

The following chart shows the maintenance costs by category.





In 2007, the cost to maintain the state highway system was \$24.97 per registered vehicle. More than half that cost (52%) was for traffic control and snow and ice removal.



Over the last 13 years, Clark County and the cities in the region have spent more than 37% of their local transportation revenue on preservation and maintenance. Much of the region's infrastructure was built many decades ago and will require significant efforts in preservation, or will need to be replaced over the next three decades. As the transportation system ages and grows over the 21-year period, transportation agencies anticipate that maintenance and preservation needs may require a greater share of transportation revenues in the future due to expanded road miles to maintain as well as the costs of deferred maintenance. Consequently, the proportion of transportation dollars needed to preserve and maintain infrastructure may increase and could require tradeoffs between making capital investment and preserving system integrity.

The estimated annual cost of operating C-TRAN's existing service in 2013 is about \$45 million which is expected to rise as C-TRAN increases the size of bus fleet and expands its transit facilities in the future. C-TRAN's 2030 Plan, adopted by the C-TRAN Board of Directors in June 2010, preserves existing bus service and looks to future needs by: adding new bus routes; adding frequency on existing bus routes; constructing bus rapid transit in the Fourth Plain Corridor; and expanding paratransit service to meet growing demand. Fixed route service hours are projected to increase by 44% to 367,000 hours. Additionally, as the Clark County population ages, the demand for paratransit service will increase, resulting in a greater portion of available resources supporting this service. Paratransit service hours, for example, are projected to more than double, increasing from 83,000 annual service hours in 2010 to 169,000 hours in 2035.

The following table summarizes preservation and maintenance costs for local and state facilities based on historical expenditures over the last 10 years. Annual transit information is from C-TRAN's 2010 Annual Financial Report. 21-year data is from C-TRAN's 2030 Plan.

### Table 4-2: Estimated Preservation and Maintenance Costs

Agency	Annual	RTP 21-years
WSDOT	\$11,480,047	\$241,080,993
Clark County and Cities	\$56,704,773	\$1,346,370,215
Total Roadway	\$68,184,820	\$1,587,451,208
Transit Operations	\$47,210,000	\$1,702,500,439

Source: WSDOT, C-TRAN

### **DESCRIPTION OF REVENUE SOURCES**

### **FEDERAL**

The federal gas tax and other transportation fees and taxes are the major federal revenue sources for transportation funding. On July 6, 2012, the President signed into law the Moving Ahead for Progress in the 21st Century Act (MAP-21). MAP-21 provided funding for fiscal years 2013 and 2014, and has continued thru short-term extension as Congress works to develop a long-term funding plan. MAP-21 incorporated performance measures to provide a more efficient investment of Federal transportation funds. MAP-21 restructures core transportation programs with programs created, eliminated, or restructured under other programs. This document includes a brief description of MAP-21 programs.

### National Highway Performance Program (NHPP)

This program provides support for the condition and performance of the National Highway System (NHS), for the construction of new facilities on the NHS, and to ensure that investments of Federal-aid funds in highway construction are directed to support progress toward the achievement of performance targets established in the State's asset management plan for the NHS. Under MAP-21 the Nation Highway System is expanded to include all principal arterials.

### Surface Transportation Program (STP)

This program provides flexible funding that may be used for projects to preserve and improve the conditions and performance of any Federal-aid highway, bridge, and tunnel on any public road. This includes improvements to roads, pedestrian and bicycle infrastructure, and transit capital projects. STP funds are divided between the follow programs:



STP-Urban Large (STP-UL): Formula allocation to the Clark County Transportation Management Area based on the population of the Vancouver Urban boundary, which includes the urban area of Vancouver, Battle Ground, Camas, and Washougal. RTC (MPO) selects projects for funding.

STP-Rural (STP-R): Formula allocation for projects outside the Urban Area boundary.
 RTC (MPO) selects projects for funding.



STP-State (STP): Formula allocation to the Washington State Department of Transportation, for use on State highway projects. The State selects projects.

### Highway Safety Improvement Program (HSIP)

This program is intended to achieve a significant reduction in traffic fatalities and serious injuries on all public roads. The HSIP requires a data-driven, strategic approach to improving highway safety.

### **Congestion Mitigation and Air Quality (CMAQ)**

This program provides a flexible funding source for transportation projects and programs to help meet the requirements of the Clean Air Act. Funding is available to reduce congestion and improve air quality for areas that do not meet the National Ambient Air Quality Standards for Ozone, carbon monoxide, or particulate matters and for former nonattainment areas that are now in compliance (maintenance areas).

### **Transportation Alternatives Program (TAP)**

MAP-21 established a new program to provide for a variety of alternative transportation projects, including many that were previously eligible activities under separately funded programs. The TAP replaces the funding from Recreational Trails, Safe Routes to School, and several other discretionary programs, wrapping them into a single funding source.

### **Community Development Block Grant (CDBG)**

CDBG funds are administered by the Department of Housing and Urban Development (HUD). Funds can be used for public facilities, economic development, housing, and comprehensive projects which benefit low and moderate income households. Projects are selected by the county.

### FTA Section 5307

This program provides grants to Urbanized Areas (UZA) for public transportation capital, planning, job access and reverses commute projects, as well as operating expenses in certain circumstances. These funds constitute a core investment in the enhancement and revitalization of public transportation systems in the nation's urbanized areas, which depend on public transportation to improve mobility and reduce congestion. Funds are allocated to the region.

### FTA Section 5309

Provides grants for new and expanded rail, bus rapid transit, and ferry systems that reflect local priorities to improve transportation options in key corridors. These are discretionary funds.

### FTA Section 5310

This program is intended to enhance mobility for seniors and persons with disabilities by providing funds for programs to serve the special needs of transit-dependent populations beyond traditional public transportation services and Americans with Disabilities Act (ADA) complementary paratransit services.



### FTA Section 5337

A new formula-based State of Good Repair program is dedicated to repairing and upgrading the nation's rail transit systems along with high-intensity motor bus systems that use high-occupancy vehicle lanes, including bus rapid transit (BRT). These funds reflect a commitment to ensuring that public transit operates safely, efficiently, reliably, and sustainably so that communities can offer balanced transportation choices that help to improve mobility, reduce congestion, and encourage economic development.

### FTA Section 5339

Provides capital funding to replace, rehabilitate and purchase buses and related equipment and to construct bus-related facilities.

### STATE

On the State level, the Motor Vehicle Fuel Tax is the primary funding source for highway maintenance and arterial construction. In addition, the state has other taxes and fees that support the funding of transportation improvements. Some of the programs funded by these revenues are described below:

### **Connecting Washington (CWA)**

In 2015, the state passed a transportation investment package known as Connecting Washington (CWA). This package spends \$8.8 billion on state and local road projects, \$1.4 billion on maintenance and preservation, about \$1 billion will go to non-highway projects, and a portion is allocated to local jurisdictions.

### Washington State Department of Transportation (WSDOT)

The Washington State Department of Transportation administers state and federal funded state highway projects. State transportation revenues are divided into separate programs. The budget for these programs is determined by the state legislature. WSDOT then prioritizes projects and determines which projects can be constructed within the budget of each program.

### **WSDOT Grant Programs**

WSDOT administers many transportation related grants that are available to local agencies. However, most of these programs are dependent on the legislature allocating funding and can vary from year to year.

### **Transportation Improvement Board (TIB) Programs**

The Washington State Legislature created the Transportation Improvement Board (TIB) to foster state investment in quality local transportation projects. The TIB distributes grant funding, which comes from the revenue generated by three cents of the statewide gas tax, to cities and urban counties for funding transportation projects. The TIB identifies and funds the highest ranking transportation projects based on criteria established by the Board for each program.

- Urban Arterial Program (UAP): Funding provided to improve safety and mobility along arterial streets in urban areas. The UAP program requires a minimum 20% local match.
- Urban Corridor Program (UCP): Funding provided for arterial street improvements that are coordinated among governmental agencies and support economic development. The UCP program requires a minimum 20% local match.
- Sidewalk Program (SP): Funding provided for pedestrian projects that enhance and promote pedestrian safety and mobility. There is both an urban and small city sidewalk program. The Urban program requires a minimum 20% local match, while the Small City program generally requires a 5% match.

- Small City Arterial Program (SCAP): Funding provided to preserve and improve the arterial roadway system for cities under 5,000 population. A local match of 5% or greater is required; a jurisdiction with a population under 500 needs 0% local match.
- Small City Pavement Preservation Program (SCPPP): Provides funding for rehabilitation and maintenance of the small city roadway system.
- Federal Match: Funding provided to meet the local match of some federally funded projects in small cities (population under 5,000). The program provides match for federal Bridge, TEA-21, and FEMA projects. The match varies by program between 12.5% and 20%. The Transportation Improvement Board funds are made available following approval of federal funds.

### **County Road Administration Board (CRAB)**

The County Road Administration Board (CRAB) was created by the Legislature in 1965 to provide statutory oversight of Washington's thirty-nine county road departments. CRAB manages two grant programs to assist counties in meeting their transportation needs.

- Rural Arterial Program (RAP): This is a state fund for financing arterial road improvements in rural areas. RAP funds cannot be used for right-of-way. Projects are rated by five criteria: (1) structural ability to carry loads; (2) capacity to move traffic at reasonable speeds; (3) adequacy of alignment and related geometrics; (4) accident experience; and (5) fatal accident experience. Projects are selected by the County Road Administration Board. The costs are shared 90% State and 10% local match.
- County Arterial Preservation Program (CAPP): Funding is provided for the preservation of existing paved county



arterials. Funding is provided to counties as direct allocation based on paved arterial lane miles by the County Road Administration Board.

### Washington State Recreation and Conservation Office (RCO)

The RCO manages nine grant programs, including the largest park grant program in the state of Washington. RTO creates and maintains opportunities for recreation, protects the best of the state's wild lands, and contributes to the state's effort to recover salmon from the brink of extinction.

### **Community Economic Revitalization Board (CERB)**

CERB was established by the legislature to make loans and/or grants for public facilities, including roads, which will stimulate investment and job opportunities, reduce unemployment, and foster economic development. The Community Economic Revitalization Board selects projects.

### Public Works Trust Fund (PWTF)

The Public Works Board was created by the legislature to meet public works needs to sustain livable communities and selects projects for the Public Works Trust Fund. The Public Works Trust Fund provides low interest loans to local governments for infrastructure improvements and is funded by utility taxes. These loans have a 4-year term for pre-construction and 20-years for construction with an interest rate of one-half percent. The program is dependent on the Washington State Legislature funding the program.

### LOCAL

Local revenue comes from a variety of sources such as property tax and impact fees for highway projects and sales tax for transit projects. Other revenues include moneys from permits, fees, and taxes.

### **Property Tax**

Clark County allocates a portion of their property taxes to the County Road Fund (Approximately \$2.25 per \$1,000 of assessed value). Cities also receive transportation dollars from the city's general funds, of which property taxes are a major revenue source.

### Arterial Street Fund (ASF)

This is the distribution of the state gasoline tax to cities and counties based on each jurisdiction's population.



### **Transportation Impact Fees (TIF)**

Transportation impact fees were authorized by the 1990 Legislature to address the impact of development activity on transportation facilities. Jurisdictions within Clark County have established Transportation Impact Fee programs. Generally, new developments and redevelopments are assessed a Traffic Impact Fee, based on their impact to the transportation system.

### **Road Improvement District (RID)**

RID's can be formed and funded by properties benefiting from an improvement. They are usually formed at the request of property owners. Local government will build the project using revenue bonds from road improvement district.

### **Frontage Improvement Agreements**

Most developments are required to construct frontage improvements. In cases where the development abuts a proposed road improvement project, it is often beneficial for the developer to pay local government for their share of the road improvement and for local government to construct the improvements as part of the overall capital project.

### **Latecomers Fees**

According to State law, new developments and re-developments may be charged "Latecomer Fees" by the County for improvements that would have been required for their development, but have been constructed by the County.

### Sales and Use Tax

C-TRAN's major revenue source is a 0.7% sales and use tax. A 0.3% sales tax that was approved in 1980, an additional 0.2% was approved by voters in 2005, and an additional 0.2% was approved by voters in 2011. This sales and use tax is a portion of the sales and use tax charged within Clark County. The tax rate can be raised to as much as 0.9% with voter approval.

### **RCW 81.104 (High Capacity Transit Legislation)**

RCW 81.104 authorizes local jurisdictions to plan for and finance high capacity transportation systems through voterapproved tax options. Funding options include an employer tax, special motor vehicle excise tax, and sales and use tax.

#### **Transit-Fare**

This is the amount of revenue generated by transit fare, ticket, and pass sales.

# **PROJECT SELECTION**

Projects programmed in the first two years of the 2017-2020 Transportation Improvement Program constitute an "agreed to" list of projects for implementation. However, due to federal fiscal constraints in any one year and a statewide management of funds on a first come basis, implementation of projects in the year programmed cannot be guaranteed.

# **FINANCIAL FEASIBILITY**

Financial feasibility is accomplished by demonstration that adequate resources are available to implement the projects programmed in the TIP. The TIP for Clark County demonstrates that it is a financially realistic program, in that projected revenue by program is adequate to meet the estimated cost of programmed projects for each year. As illustrated on Table 1 on the next page, there is a remaining balance of revenue between years 2017-2020.



		(Co	st in Thousands	of Dollars)		
Funding		Carry-Over		Available	Program	Remaining
Туре	Year	Previous Yr.	Allocation	Revenue	Totals	Funds
Section 5307	2017	\$9,504	\$4,752	\$14,256	\$9,504	\$4,752
	2018	\$4,752	\$4,752	\$9,504	\$4,752	\$4,752
	2019	\$4,752	\$4,752	\$9,504	\$4,752	\$4,752
	2020	\$4,752	\$4,752	\$9,504	\$4,752	\$4,752
Section 5310	2017	\$570	\$285	\$855	\$570	\$285
	2018	\$285	\$285	\$570	\$285	\$285
	2019	\$285	\$285	\$570	\$285	\$285
	2020	\$285	\$285	\$570	\$285	\$285
Section 5337	2017	\$150	\$75	\$225	\$150	\$75
	2018	\$75	\$75	\$150	\$75	\$75
	2019	\$75	\$75	\$150	\$75	\$75
	2020	\$75	\$75	\$150	\$75	\$75
Section 5339	2017	\$7,250	\$585	\$7,835	\$7,250	\$585
	2018	\$585	\$585	\$1,170	\$585	\$585
	2019	\$585	\$585	\$1,170	\$585	\$585
	2020	\$585	\$585	\$1,170	\$585	\$585
CMAQ	2017	(\$2,942)	\$3,072	\$130	\$128	\$2
	2018	\$2	\$3,072	\$3,074	\$2,835	\$239
	2019	\$239	\$3,072	\$3,311	\$2,594	\$717
	2020	\$717	\$3,072	\$3,789	\$2,878	\$911
STP	2017	(\$5,272)	\$5,437	\$165	\$0	\$165
Regional	2018	\$165	\$5,437	\$5,602	\$5,590	\$12
	2019	\$12	\$5,437	\$5,449	\$4,465	\$984
	2020	\$984	\$5,437	\$6,421	\$5,925	\$496

## Table 1: 2017-2020 Financial Feasibility Summary

		(Co	st in Thousands	of Dollars)		
Funding		Carry-Over		Available	Program	Remaining
Туре	Year	Previous Yr.	Allocation	Revenue	Totals	Funds
ТАР	2017	\$210	\$540	\$750	\$148	\$602
	2018	\$602	\$540	\$1,142	\$425	\$717
	2019	\$717	\$540	\$1,257	\$100	\$1,157
	2020	\$1,157	\$540	\$1,697	\$0	\$1,697
State Selected	2017	\$0	\$10,088	\$10,088	\$10,088	\$0
HSIP, NHPP, STP-	2018	\$0	\$8,153	\$8,153	\$8,153	\$0
State, SRTS	2019	\$0	\$8,526	\$8,526	\$8,526	\$0
	2020	\$0	\$9,016	\$9,016	\$9,016	\$0
Discretionary	2018	\$0	\$900	\$900	\$900	\$0
State/Local	2017	\$0	\$50,282	\$50,282	\$50,282	\$0
	2018	\$0	\$27,175	\$27,175	\$27,175	\$0
	2019	\$0	\$10,512	\$10,512	\$10,512	\$0
	2020	\$0	\$35,012	\$35,012	\$35,012	\$0
Financial Feasibilit	y	\$9,470	\$218,649	\$228,119	\$219,318	\$8,801

# Table 1 Continued: 2017-2020 Financial Feasibility Summary



# Chapter 3: 2017-2020 Funding Secured Projects

# INTRODUCTION

Chapter III includes the list of all federally funded and regionally significant funded transportation projects within the Clark County, Washington region. Only regionally significant projects that plan to obligate funds within the next four years are included in this chapter. The list of projects included in the Transportation Improvement Program (TIP) often change and the most updated list of projects can be found at <u>http://wsdot.wa.gov/LocalPrograms/Projects/Reports/ProjectSearch.aspx</u>.

Projects programmed in the first two years of the 2017-2020 Transportation Improvement Program constitute an "agreed to" list of projects for implementation. The third and fourth years of projects will proceed it future years.

## **Program Summary**

The program of planned projects for 2017-2020 is provided on the annual summary sheets beginning on page 30. The annual program summary includes the projects by funding source and project phase. Project phases include Preliminary Engineering (PE), Right-of-Way (RW), and Construction (CN). Project information includes project priority, sponsoring agency, project name, project description, and funding information.

# **STIP Project Information**

State Transportation Improvement Program detailed project pages are included after the Program Summary and begin following page 36 (STIP pages 1-70). In this section, detailed information is provided on each project individually. This detailed project information includes project title, project description, funding information and other project information. Projects are listed in alphabetical order by agency and project name.

## Table 2: 2017 Summary

	-				Year of Exp	<u>enditure Co</u>	st in Thousan	ds of Dollars
Funding					Federal	State	Local	Total
Туре	Priority	Agency	Project Description	Phase	Funds	Funds	Funds	Funds
Section 5307	1	C-TRAN	Preventative Maintenance	All	\$9,504		\$2,376	\$11,880
	Secti	ion 5307 Prog	ram Totals		\$9,504	\$0	\$2,376	\$11,880
Section 5310	1	C-TRAN	ADA Expansion	All	\$570		\$143	\$713
	Secti	ion 5310 Prog	am Totals		\$570	\$0	\$143	\$713
Section 5337	1	C-TRAN	Bus Replacement	All	\$150		\$38	\$188
	Secti	ion 5337 Prog	ram Totals		\$150	\$0	\$38	\$188
Section 5339	1	C-TRAN	Bus Replacement	All	\$7,250		\$1,813	\$9,063
	Secti	ion 5339 Prog	ram Totals		\$7,250	\$0	\$1,813	\$9,063
CMAQ	1	C-TRAN	Open Trip Planner and Alerts System	All	\$128		\$32	\$160
	СМА	Q Program Tot	als		\$128	\$0	\$32	\$160
STP-Regional	STP	(Regional) Pro	gram Totals		\$0	\$0	\$0	\$0
ТАР	1	WFL	Main Avenue Access Improvements	CN	\$148		\$2,910	\$3,058
			Multi-use pathway, Ridgefield to Wildlife Refuge					
	Tran	sportation Alt	ernatives Program Totals		\$148	\$0	\$2,910	\$3,058
HSIP	1	WSDOT	SR-500/112th Ave to I-205-Add WB Lane	PE	\$230		\$10	\$239
	1	WSDOT	SR-500/NE 42nd Ave and 54th Ave Intersections	PE	\$96		\$4	\$100
	1	WSDOT	SWR/Regionwide Curve Warning Sign Update	PE	\$9		\$0	\$9
	1	WSDOT	SWR Regionwide Basic Safety-Guardrail	PE	\$9		\$0	\$9
	1	WSDOT	SWR Regionwide Basic Safety-Signing	PE	\$2		\$0	\$2
	1	WSDOT	SWR Regionwide Safety-Shoulder Rumble Strips	PE	\$10		\$0	\$10
	HSIP	Program Tota	ls		\$355	\$0	\$15	\$369
STP-State	1	WSDOT	Asphalt/Chip Seal Preservation	PE	\$148		\$0	\$148
				CN	\$1,009		\$0	\$1,009
	1	WSDOT	SWR Regionwide Curb Ramps-ADA Compliance	СМ	\$476		\$10	\$486
	1	WSDOT	SWR Regionwide Curb Ramps-ADA Compliance	CN	\$43		\$2	\$45
	STP-	State Program	Totals		\$1,677	\$0	\$12	\$1,689

## Table 2 Continued: 2017 Summary

					Year of Exp	enditure Cos	st in Thousan	ds of Dollars
Funding					Federal	State	Local	Total
Туре	Priority	Agency	Project Description	Phase	Funds	Funds	Funds	Funds
NHPP	1	WSDOT	Asphalt/Chip Seal Preservation	PE	\$57		\$8	\$65
				CN	\$1,959		\$59	\$2,018
	1	WSDOT	I-5/Ridgefield Port of Entry-Scale House Recon.	CN	\$1,136		\$23	\$1,159
	1	WSDOT	I-205 and I-5 Pavement Rehabilitation	CN	\$3,724		\$76	\$3,800
	1	WSDOT	I-5/SB North Fork Lewis River Bridge-Resurface	CN	\$730		\$15	\$745
	NHP	P Program Tota			\$7,606	\$0	\$182	\$7,787
SRTS	1	Washougal	Jemtegaard Trail Improvements	CN	\$451		\$159	\$610
	SRTS	S Program Tota			\$451	\$0	\$159	\$610
State/Local	1	Battle Ground	NW 5th Way Extension to SR-503	CN		\$940		\$940
	1		SR-502/SR-503 Right Turn Lanes	PE		\$210	\$166	\$376
	1	Battle Ground	SW 1st Way Improvements	PE		\$120		\$120
			New 2 lane road from SW 12 Av. to SW 15th Av.					
	1	Battle Ground	West Main Left Turn Pocket Re-Alignment	PE		\$15		\$15
	1	Camas	NW Brady Road Improvements	RW			\$800	\$800
			Improve to 3 lanes, NW 16th to NW 25th Av.					
	1	Clark County	Highway 99 Pedestrian/Bicycle Improvements	RW		\$150		\$150
			Improve sidewalk & bike lane, add midblock crossing					
	1	Clark County	NE 10th Avenue, NE 154 to NE 164th Street	CN			\$17,513	\$17,513
			Construct bridge over Whipple Creek					
	1	Clark County	NE 119th Street, 50th Av. to 72nd Av.	CN			\$4,778	\$4,778
			Improve to 3 lane arterial w/sidewalk & Bike Lanes					
	1	P. Vancouver	W. Vancouver Freight Access Grain Track	CN		\$2,900	\$13,400	\$16,300
	1	WSDOT	SR-14 Access Improvements	RW		\$100		\$100
			Improve access to SR-14 in Washougal area					
	1	WSDOT	SR-14/West Camas Slough Bridge - Widening	RW		\$500		\$500
	1	WSDOT	SR-501/I-5 to Port of Vancouver	PE		\$1,000		\$1,000
			Reconstruct to allow movement of large vehicles					
	1	WSDOT	SWR Various Locations-Upgrade Electrical	PE		\$12		\$12
	State/Loc	al Program Tot			\$0	\$5,947	\$36,657	\$42,605

## Table 3: 2018 Summary

	-				Year of Exp	enditure Co	st in Thousan	ds of Dollars
Funding					Federal	State	Local	Total
Туре	Priority	Agency	Project Description	Phase	Funds	Funds	Funds	Funds
Section 5307	1	C-TRAN	Preventative Maintenance	All	\$4,752		\$1,188	\$5,940
	Secti	ion 5307 Progr	am Totals		\$4,752	\$0	\$1,188	\$5,940
Section 5310	1	C-TRAN	ADA Expansion	All	\$285		\$71	\$356
	Secti	ion 5310 Progr	am Totals		\$285	\$0	\$71	\$356
Section 5337	1	C-TRAN	Bus Replacement	All	\$75		\$19	\$94
	Secti	ion 5337 Progr	am Totals		\$75	\$0	\$19	\$94
Section 5339	1	C-TRAN	Bus Replacement	All	\$585		\$146	\$731
	Secti	ion 5339 Progr	am Totals		\$585	\$0	\$146	\$731
CMAQ	1	C-TRAN	Bus Replacement	All	\$720		\$180	\$900
	2	Vancouver	Fourth Plain Subarea Sidewalk Infill Project	CN	\$380		\$59	\$439
			Sidewalks on Neals Lane and Rossiter Lane					
	3	WSDOT	SR 503 ATIS Infill, 4th Plain to Main St.	CN	\$865		\$135	\$1,000
	4	WSDOT	SR-503, Fourth Plain to Main ITS Device Infill	PE	\$33		\$7	\$40
	5	Clark County	Signal Timing, Evaluation, Verification and Enh.	CN	\$698		\$174	\$872
	6	Vancouver	Mill Plain Blvd. Arrival on Green Imp.	CN	\$73		\$25	\$98
	7	WSDOT	SR-14 ATIS Infill, I-5 to Evergreen	PE	\$67		\$23	\$90
	СМА	Q Program Tot	als		\$2,835	\$0	\$604	\$3,439
STP-Region	1	Washougal	Evergreen/32nd St. Intersection	CN	\$850		\$597	\$1,447
STP-Urban	2	Clark County	NE 119th Street, 50th Av. to 72nd Av. Improve to 3 lane arterial w/sidewalk & Bike Lanes	CN	\$1,885			\$1,885
	3	Clark County	Highway 99 Pedestrian/Bicycle Improvements	CN	\$200	\$575	\$81	\$856
	4	RTC	VAST/TSMO Coordination and Mgt.	PE	\$355	\$J7J	\$51	\$410
	5	RTC	UPWP & CMP	PE	\$255		\$35	\$295
STP-Rural	1	RTC	UPWP & CMP	PE	\$45		\$40	\$293
STF-Kulai	2	Port of	Pioneer Street Railroad Overpass	CN	\$2,000	\$7,468	\$932	\$10,400
	2	Ridgefield	Construct bridge over RR to access Port property		\$ <b>2,000</b>	\$7,400	\$9 <u>5</u> 2	\$10,400
	бар	(Regional) Prog		<u> </u>	\$5,590	\$8,043	\$1,712	\$15,345
ТАР	1	$\cdot \cdot $	Chelatchie Prairie Rail with Trail	CN	\$225	ΨΟ,ΟΤΟ	\$380	\$605
IAF		Dattle Ground	Paved path east of Grace Av. Rasmussen to Main		φζζο		\$30U	φ003
	2	Clark County	Highway 99 Pedestrian/Bicycle Improvements	CN	\$200	\$220		\$420
	_	5	ernatives Program Totals		\$200 <b>\$425</b>	\$220 \$220	\$380	\$ <b>1,025</b>
		sportation Alte	tillatives flugialli iutais		J4723	<b>Φ440</b>	\$200	\$1,UZO

## Table 3 Continued: 2018 Summary

					Year of Exp	enditure Cos	st in Thousan	ds of Dollars
Funding					Federal	State	Local	Total
Туре	Priority	Agency	Project Description	Phase	Funds	Funds	Funds	Funds
HSIP	1	WSDOT	Regionwide Curve Warning Sign Update	CN	\$78		\$2	\$80
	1	WSDOT	SWR Regionwide Basic Safety-Guardrail	CN	\$81		\$2	\$83
	1	WSDOT	SWR Regionwide Basic Safety-Signing	CN	\$20		\$0	\$20
	1	WSDOT	SWR Regionwide Safety-Shoulder Rumble Strips	CN	\$88		\$2	\$90
	HSIP	• Totals			\$267	\$0	\$5	\$273
STP-State	1	WSDOT	Asphalt/Chip Seal Preservation	CN	\$1,506		\$0	\$1,506
	1	WSDOT	I-5/Woodland Vic. At Horseshoe Lake-Pump	CN	\$403		\$8	\$412
	1	WSDOT	SR-503/Brush Prairie RR Xing-Bus Pullout Ln	CN	\$562		\$11	\$573
	1	WSDOT	SWR Regionwide Curb Ramps-ADA Compliance	CN	\$238		\$5	\$242
	STP-	State Program	Totals		\$2,709	\$0	\$25	\$2,734
NHPP	1	WSDOT	Asphalt/Chip Seal Preservation	PE	\$97		\$4	\$101
				CN	\$335		\$37	\$372
	1	WSDOT	I-5/NB Interstate Bridge-S. Tower Trunnion	CN	\$2,450		\$50	\$2,500
	1	WSDOT	I-5/Ridgefield Port of Entry-Scale House	CN	\$2,294		\$47	\$2,341
	NHP	P Program Tota	als		\$5,176	\$0	\$138	\$5,314
SRTS	SRTS	S Program Tota	ls		\$0	\$0	\$0	\$0
Discretionary	1	P. Ridgefield	Pioneer Street Railroad Overpass	CN	\$900		\$0	\$900
	Disc	retionary Prog	ram Totals		\$900	\$0	\$0	\$900
State/Local	1	Battle Ground	SR-502/SR-503 Right Turn Lanes	RW		\$500	\$125	\$625
				CN		\$1,390		\$1,390
	1	Battle Ground	SW 1st Way Improvements	RW		\$500		\$500
			New 2 lane road from SW 12 Av. to SW 15th Av.	CN		\$580		\$580
	1	Battle Ground	West Main Left Turn Pocket Re-Alignment	RW		\$10		\$10
				CN		\$25		\$25
	1	Clark County	NE 119th Street East, 87th Av. to 112th Av.	CN			\$5,277	\$5,277
			Improve to 5 lane arterial w/sidewalk & Bike Lanes					
	1	WSDOT	SR-14 Access Improvements	RW		\$1,300		\$1,300
			Improve access to SR-14 in Washougal area	CN		\$4,900		\$4,900
	1	WSDOT	SWR Various Locations-Upgrade Electrical	CN		\$18		\$18
	State/Loc	al Totals			\$0	\$9,223	\$5,402	\$14,625

## Table 4: 2019 Summary

							st in Thousan	
Funding	Duisuitas	A	Ducie et De conjustion	Dhase	Federal	State Funda	Local	Total
Type	Priority	Agency	Project Description	Phase	Funds	Funds	Funds	Funds
Section 5307	1	C-TRAN	Preventative Maintenance	All	\$4,752	<b>#</b> 0	\$1,188	\$5,940
		ion 5307 Progr			\$4,752	\$0	\$1,188	\$5,940
Section 5310	1	C-TRAN	ADA Expansion	All	\$285		\$71	\$356
	Secti	ion 5310 Progr			\$285	\$0	\$71	\$356
Section 5337	1	C-TRAN	Bus Replacement	All	\$75		\$19	\$94
	Secti	ion 5337 Progr	am Totals		\$75	\$0	\$19	\$94
Section 5339	1	C-TRAN	Bus Replacement	All	\$585		\$146	\$731
	Secti	ion 5339 Progr	am Totals		\$585	\$0	\$146	\$731
CMAQ	1	WSDOT	SR-503, Fourth Plain to Main ITS Device Infill	CN	\$275		\$60	\$335
-	2	WSDOT	SR-14 ATIS Infill; I-5 to Evergreen	CN	\$753		\$258	\$1,010
	3	C-TRAN	Mill Plain TSP Phase II	All	\$196		\$67	\$263
	4	WSDOT	Centralized Signal System	CN	\$149		\$51	\$200
	5	Vancouver	BRT Corridor Ft Vancouver/McLoughlin Sidewalk	CN	\$822		\$128	\$950
			Pedestrian improvements in vic. of Clark College					
	6	Port of	Port Connector Bike/Ped Path	CN	\$400		\$300	\$700
		Vancouver	Multi-use path from Port Office to Gateway Av.					
	СМА	Q Program Tot		-	\$2,594	\$0	\$864	\$3,458
STP-Region	1	Vancouver	Mill Plain and 104th Av. Safety	CN	\$2,000		\$320	\$2,320
STP-Urban			Realignment of 104th Avenue at Mill Plain					
	2	Clark County	NE 10th Av, NE 154th to NE 164th St.	CN	\$1,840		\$0	\$1,840
			Construct bridge over Whipple Creek					
	3	RTC	VAST/TSMO Coordination and Mgt.	PE	\$275		\$43	\$318
	4	RTC	UPWP & CMP Support	PE	\$300		\$47	\$347
STP-Rural	1	RTC	UPWP & CMP Support	PE	\$50 <b>\$4,465</b>		\$8	\$58
	STP		rional) Program Totals			\$0	\$418	\$4,883
TAP	,		CN	\$100			\$100	
			Multi-use path from Port Office to Gateway Av.					
	Tran	sportation Alte	ernatives Program Totals		\$100	\$0	\$0	\$100

## Table 4 Continued: 2019 Summary

					Year of Exp	enditure Co	st in Thousan	ds of Dollars
Funding					Federal	State	Local	Total
Туре	Priority	Agency	Project Description	Phase	Funds	Funds	Funds	Funds
HSIP	1	WSDOT	I-205 and SR-14 - Corridor Safety Imp.	PE	\$373		\$16	\$388
	1	WSDOT	SR-500/4th Plain Blvd, Intersection Safety Imp.	PE	\$69		\$3	\$72
	1	WSDOT	SR-500/NE Robinson Rd and NE 3rd St.	PE	\$128		\$5	\$133
	1	WSDOT	SR-503/NE 154th St. to SR-502 - Median Barrier	PE	\$169		\$7	\$176
	1	WSDOT	Regionwide High Friction Surface Install	PE	\$12		\$0	\$13
	1	WSDOT	Regionwide Shoulder Rumble Strip Install	PE	\$10		\$0	\$10
	1	WSDOT	SWR Regionwide Basic Safety - Signing	PE	\$5		\$0	\$5
	1	WSDOT	SWR Regionwide Basic Safety - Guardrail	PE	\$21		\$1	\$22
	HSIP	• Totals			\$786	\$0	\$33	\$819
STP-State	1	WSDOT	Asphalt/Chip Seal Preservation	PE	\$64		\$3	\$66
	1	WSDOT	SWR Regionwide Curb Ramps-ADA Compliance	CN	\$221		\$5	\$225
	1	WSDOT	SR-500/112th Ave to I-205-Add WB Lane	CN	\$1,795		\$37	\$1,832
	1	WSDOT	SWR Regionwide Curb Ramps-ADA Compliance	PE	\$36		\$2	\$38
	STP-	State Program	Totals		\$2,115	\$0	\$45	\$2,161
NHPP	1	WSDOT	Asphalt/Chip Seal Preservation	CN	\$2,808		\$56	\$2,864
	1	WSDOT	I-5/NB Interstate Bridge-S. Tower Trunnion	CN	\$2,817		\$57	\$2,875
	NHP	P Program Tota	als		\$5,625	\$0	\$114	\$5,738
SRTS	SRTS	5 Program Tota	ls		\$0	\$0	\$0	\$0
State/Local	1	Battle Ground	NW 12th Av./NW 1st St. Right Turn Lane	PE		\$30		\$30
	1	Battle Ground	NW 15th Av/W Main St. Intersection Imp. Widen to 4 lanes w/dual left turn lanes	PE		\$85		\$85
	1	Battle Ground	NW 5th Street New urban collector SR-503 to N. Parkway Av.	PE		\$200		\$200
	1	Camas	NW Brady Road Improvements Improve to 3 lanes, NW 16th to NW 25th Av.	CN		\$6,000		\$6,000
	1	WSDOT	SR-14/West Camas Slough Bridge-Widening	CN		\$1,000		\$1,000
	1	WSDOT	SR-501/I-5 to Port of Vancouver	CN		\$300		\$300
			Reconstruct to allow movement of large vehicles					
	State/Loc	al Totals			\$0	\$7,615	\$0	\$7,615

## Table 5: 2020 Summary

					Year of Exp	enditure Co.	st in Thousan	ds of Dollars
Funding					Federal	State	Local	Total
Туре	Priority	Agency	Project Description	Phase	Funds	Funds	Funds	Funds
Section 5307	1	C-TRAN	Preventative Maintenance	All	\$4,752		\$1,188	\$5,940
	Secti	on 5307 Progr	am Totals		\$4,752	\$0	\$1,188	\$5,940
Section 5310	1	C-TRAN	ADA Expansion	All	\$285		\$71	\$356
	Secti	ion 5310 Progr	am Totals		\$285	\$0	\$71	\$356
Section 5337	1	C-TRAN	Bus Replacement	All	\$75		\$19	\$94
	Secti	on 5337 Progr	am Totals		\$75	\$0	\$19	\$94
Section 5339	1	C-TRAN	Bus Replacement	All	\$585		\$146	\$731
	Secti	ion 5339 Progr	am Totals		\$585	\$0	\$146	\$731
CMAQ	1	Battle Ground	Small Cities ATMS	CN	\$276		\$95	\$371
			Update signal system Battle Ground, Camas, Washou	gal				
	2	Clark County	Signal Timing, Evaluation, Verification, Enh. 2	PE	\$102		\$35	\$137
				CN	\$240		\$83	\$323
	3	WSDOT	Centralized Signal System Enhancement	PE	\$48		\$17	\$65
				CN	\$287		\$98	\$385
	4	C-TRAN	Bus Replacement	All	\$1,925		\$1,699	\$3,624
	СМА	Q Program Tota	als		\$2,878	\$0	\$2,028	\$2,028
<b>STP-Region</b> STP-Urban	1	Clark County	NE 119th Street, 87th Av. to 112th Av. Improve to 3 lane arterial w/sidewalk & Bike Lanes	CN	\$3,100		\$0	\$3,100
	2	Vancouver	NE 137th Av. Corridor Completion Improve to 3 lane with roundabouts	RW	\$950		\$4,450	\$5,400
	3	RTC	Urban Freeway Corridors Operations Study Analyze operation and system mgt. improvements	PE	\$150		\$23	\$173
	3	RTC	VAST/TSMO Coordination and Mgt.	PE	\$325		\$51	\$376
	3	RTC	UPWP & CMP Support	PE	\$340		\$53	\$393
STP-Rural	1	Clark County	NE Blair Rd, SR-500 to MP 2.47	CN	\$1,000		\$1,050	\$2,050
	2 RTC UPWP & CMP Support						\$9	\$69
	STP (Regional) Program Totals						\$5,637	\$11,562
ТАР	Tran	sportation Alte	ernatives Program Totals		\$0	\$0	\$0	\$0

## Table 5 Continued: 2020 Summary

					Year of Exp	enditure Cos	st in Thousan	ds of Dollars
Funding					Federal	State	Local	Total
Туре	Priority	Agency	Project Description	Phase	Funds	Funds	Funds	Funds
HSIP	1	WSDOT	SR-500/NE Robinson Rd and NE 3rd St.	CN	\$1,463	Funds         Funds         Funds         I           1,463         \$30         \$30           \$110         \$30         \$30           \$110         \$2         \$30           \$110         \$22         \$30           \$110         \$22         \$30           \$88         \$22         \$1           \$47         \$1         \$1           \$47         \$1         \$1           \$47         \$1         \$1           \$47         \$1         \$1           \$100         \$10         \$1           \$260         \$40         \$45           \$195         \$60         \$129           \$184         \$4         \$4           \$5,350         \$0         \$129           \$284         \$11         \$1           \$673         \$14         \$1           \$673         \$1         \$1           \$673         \$1         \$1           \$673         \$1         \$1           \$1         \$1         \$1           \$673         \$1         \$1           \$20         \$40         \$1           \$450         \$2		\$1,493
	1	WSDOT	Regionwide High Friction Surface Install	CN	\$110		\$2	\$113
	1	WSDOT	Regionwide Shoulder Rumble Strip Install	CN	\$88		\$2	\$90
	1	WSDOT	SWR Regionwide Basic Safety - Signing	CN	\$47		\$1	\$48
	HSIP	<b>Totals</b>			\$1,709	\$0	\$35	\$1,744
STP-State	1	WSDOT	Asphalt/Chip Seal Preservation	CN	\$2,260		\$45	\$2,305
	1	WSDOT	I-205 and SR-14 - Corridor Safety Imp.	CN	\$3,711		\$76	\$3,787
	1	WSDOT	SWR Regionwide Basic Safety - Guardrail	CN	\$195		\$4	\$199
	1	WSDOT	SWR Regionwide Curb Ramps-ADA Compliance	CN	\$184		\$4	\$188
	STP-	State Program	Totals		\$6,350	\$0	\$129	\$6,479
NHPP	1	WSDOT	Asphalt/Chip Seal Preservation	PE	\$284		\$11	\$295
	1	WSDOT	SR-500/4th Plain Blvd, Intersection Safety Imp.	CN	\$673		\$14	\$687
	NHP	P Program Tota	ıls		\$957	\$0	\$25	\$982
SRTS	SRTS	S Program Tota	ls		\$0	\$0	\$0	\$0
State/Local	1	Battle Ground	NW 12th Av./NW 1st St. Right Turn Lane	RW		\$20		\$20
				CN		\$450		\$450
	1	Battle Ground	NW 15th Av/W Main St. Intersection Imp.	RW		\$200		\$200
			Widen to 4 lanes w/dual left turn lanes	CN		\$565		\$565
	1	Battle Ground	NW 5th Street	RW		\$300		\$300
			New urban collector SR-503 to N. Parkway Av.	CN		\$1,500		\$1,500
	1	WSDOT	SR-14/West Camas Slough Bridge-Widening	CN		\$18,000		\$18,000
	1	WSDOT	SR-501/I-5 to Port of Vancouver	CN		\$4,700		\$4,700
			Reconstruct to allow movement of large vehicles					
	State/Loc	al Program Tot	als		\$0	\$25,735	\$0	\$25,735

#### 2017 to 2020

# (Project Funds to Nearest Dollar)

MPO/RTPO: RTC	Y Inside	N Outside	September 20, 2016

County: Clark

Agency: Battle Ground

Func Cls	Project Number Pl	IN	STIP ID	lmp Type	Total Project Length	Environmental Type	RW Required	Begin Termini	End Termini	Total Est. Cost of Project	STIP Amend. No.
16	4463(001)		BG13-02	28	0.240	CE	No	East Main Street	SE Rasmussen Boulevard	705,000	

Chelatchie Prairie Rail with Trail

Construct a paved shared trail adjacent to the existing railroad tracks.

			Federal Funds				
Phase	Start Date	Federal Fund Code		State Fund Code	State Funds	Local Funds	Total
CN	2018	TAP(UL)	225,000		0	380,000	605,000
		Project Totals	225,000		0	380,000	605,000
Expenditu	re Schedule						
I	Phase		1st	2nd	3rd	4th	5th & 6th
	CN		0	605,000	0	0	0
	Tota	ls	0	605,000	0	0	0

#### 2017 to 2020

# (Project Funds to Nearest Dollar)

MPO/RTPO: RTC	Y Inside	N Outside	September 20, 2016

County: Clark

Agency: Battle Ground

Fund Cls	Project Number	PIN	STIP ID	lmp Type	Total Project Length	Environmental Type	RW Required	Begin Termini	End Termini	Total Est. Cost of Project	STIP Amend. No.
00			BG11-08e	03	0.050	CE	Yes	NW 2nd Street	NW 1st Street	500,000	

NW 12th Avenue/NW 1st Street Right Turn Lane

Add a southbound right turn lane at the intersection of NW 12th Avenue and NW 1st Street.

ananig								
Phase	Start Date	Federal Fund		Federal Funds	State Fund Code	State Funds	Local Funds	Total
PE	2019			0	CWA	30,000	0	30,000
RW	2020			0	CWA	20,000	0	20,000
CN	2020			0	CWA	450,000	0	450,000
		Project	Totals	0		500,000	0	500,000
Expenditu	re Schedule							
F	Phase		1st		2nd	3rd	4th	5th & 6th
	PE		0		0	25,000	5,000	0
	RW		0		0	0	20,000	0
	CN		0		0	0	300,000	150,000
	Tota	s	0		0	25,000	325,000	150,000

#### 2017 to 2020

# (Project Funds to Nearest Dollar)

MPO/RTPO: RTC	Y Inside	N Outside	September 20, 2016

County: Clark

Agency: Battle Ground

Func Cls	Project Number	PIN	STIP ID	lmp Type	Total Project Length	Environmental Type	RW Required	Begin Termini	End Termini	Total Est. Cost of Project	STIP Amend. No.
00			BG11-08f	03	0.130	CE	Yes	NW 2nd Street	W Main Street	850,000	

NW 15th Avenue/W Main Street Intersection Improvements

Widen road to four lanes with dual left turn lanes, storm drainage, sidewalks, street lighting, and landscaping.

anang								
Phase	Start Date	Federal	Fund Code	Federal Funds	State Fund Code	State Funds	Local Funds	Total
PE	2019			0	CWA	85,000	0	85,000
RW	2020			0	CWA	200,000	0	200,000
CN	2020			0	CWA	565,000	0	565,000
		Р	roject Totals	0		850,000	0	850,000
Expenditu	re Schedule							
F	Phase		1st		2nd	3rd	4th	5th & 6th
	PE		0		0	70,000	15,000	0
	RW		0		0	0	200,000	0
	CN		0		0	0	400,000	165,000
	Total	s	0		0	70,000	615,000	165,000

#### 2017 to 2020

## (Project Funds to Nearest Dollar)

MPO/RTPO: RTC	Y Inside	N Outside	September 20, 2016
---------------	----------	-----------	--------------------

County: Clark

Agency: Battle Ground

Func Cls	Project Number	PIN	STIP ID	lmp Type	Total Project Length	Environmental Type	RW Required	Begin Termini	End Termini	Total Est. Cost of Project	STIP Amend. No.
00			BG11-08d	01	0.500	CE	Yes	SR 503	N Parkway Avenue	2,000,000	

#### NW 5th Street

Construct new urban neighborhood collector, storm drainage, sidewalks, landscaping, signing, and bike lanes.

anang								
Phase	Start Date	Federal F	und Code	Federal Funds	State Fund Code	State Funds	Local Funds	Total
PE	2019			0	CWA	200,000	0	200,000
RW	2020			0	CWA	300,000	0	300,000
CN	2020			0	CWA	1,500,000	0	1,500,000
		Pro	ject Totals	0		2,000,000	0	2,000,000
Expenditu	re Schedule							
I	Phase		1st		2nd	3rd	4th	5th & 6th
	PE		0		0	150,000	50,000	0
	RW		0		0	0	300,000	0
	CN		0		0	0	1,000,000	500,000
	Total	ls	0		0	150,000	1,350,000	500,000

#### 2017 to 2020

## (Project Funds to Nearest Dollar)

MPO/RTPO: RTC	Y Inside	N Outside	September 20, 2016
---------------	----------	-----------	--------------------

County: Clark

Agency: Battle Ground

Func Cls	Project Number	PIN	STIP ID	lmp Type	Total Project Length	Environmental Type	RW Required	Begin Termini	End Termini	Total Est. Cost of Project	STIP Amend. No.
00	CNWA (004)		BG11-08a	01	0.100	CE	Yes	NW 5th Way	SR 503	1,135,000	

NW 5th Way & W 12th Signal Removal (SR 502/SR 503 Corridor)

Extend NW 5th Way from its current terminus to SR 503; create a right in/right out at SR 503 and at NW 12th Ave & SR 502; extend left turn pocket at NW 15th Ave; remove signals at NW 12th Ave & SR 502.

Phase	Start Date	Federal Fund Code	Federal Funds Stat	e Fund Code	State Funds	Local Funds	Total
CN	2017		0	CWA	940,000	0	940,000
		Project Totals	0		940,000	0	940,000
Expenditu	re Schedule						
F	Phase	1st	2n	d	3rd	4th	5th & 6th
	CN	940,000		0	0	0	0
	Tota	s 940,000		0	0	0	0

#### 2017 to 2020

## (Project Funds to Nearest Dollar)

MPO/RTPO: RTC	Y Inside	N Outside	September 20, 2016

County: Clark

Agency: Battle Ground

					Total Project					Total Est.	STIP
unc Is	Project Number	PIN	STIP ID	lmp Type	Length	Environmental Type	RW Required	Begin Termini	End Termini	Cost of Project	Amend. No.

Small Cities ATMS

Expansion of the Clark County's ATMS.now license, update traffic controllers, installation of wireless radios to connect to existing fiber systems, and installation of cameras within the Cities of Battle Ground, Camas, and Washougal.

Funding
---------

			Federal Funds				
Phase	Start Date	Federal Fund Code		State Fund Code	State Funds	Local Funds	Total
CN	2020	CMAQ	276,000		0	95,400	371,400
		Project Totals	276,000		0	95,400	371,400
Expenditu	re Schedule						
F	Phase		1st	2nd	3rd	4th	5th & 6th
	CN		0	0	0	371,400	0
	Tota	s	0	0	0	371,400	0

#### 2017 to 2020

# (Project Funds to Nearest Dollar)

MPO/RTPO: RTC	Y Inside	N Outside	September 20, 2016

County: Clark

Agency: Battle Ground

					Total Project					Total Est.	STIP
Fund Cls	Project Number	PIN	STIP ID	lmp Type	Length	Environmental Type	RW Required	Begin Termini	End Termini	Cost of Project	Amend. No.
12			BG11-08	03	0.000	CE	Yes	SR 503	SR 503	2,391,400	

SR 502/SR 503 Right Turn Lanes

Add dedicated right turn lanes to the North, East, and West legs of the intersection of SR 502 & SR 503

			Federal Funds				
Phase	Start Date	Federal Fund Code		State Fund Code	State Funds	Local Funds	Total
PE	2017		0	CWA	210,000	166,400	376,400
RW	2018		0	CWA	500,000	125,000	625,000
CN	2018		0	CWA	1,390,000	0	1,390,000
		Project Totals	0		2,100,000	291,400	2,391,400
Expenditu	re Schedule						
F	Phase	1s	t	2nd	3rd	4th	5th & 6th
	PE	200,000	)	176,400	0	0	0
	RW	(	) (	625,000	0	0	0
	CN	(	) 1,0	000,000	390,000	0	0
	Total	s 200,000	) 1,8	301,400	390,000	0	0

#### 2017 to 2020

# (Project Funds to Nearest Dollar)

MPO/RTPO: RTC	Y Inside	N Outside	September 20, 2016

County: Clark

Agency: Battle Ground

Fun Cls	: Project Number	PIN	STIP ID	lmp Type	Total Project Length	Environmental Type	RW Required	Begin Termini	End Termini	Total Est. Cost of Project	STIP Amend. No.
00			BG11-08b	01	0.120	CE	Yes	SW 15th Avenue	SW 12th Avenue	1,200,000	

SW 1st Way Improvements

New two lane road, storm drainage, sidewalk, landscaping, and street lighting.

. anang								
Phase	Start Date	Federal	Fund Code	Federal Funds	State Fund Code	State Funds	Local Funds	Total
PE	2017			0	CWA	120,000	0	120,000
RW	2018			0	CWA	500,000	0	500,000
CN	2018			0	CWA	580,000	0	580,000
		Pr	oject Totals	0		1,200,000	0	1,200,000
Expenditu	re Schedule							
I	Phase		1st		2nd	3rd	4th	5th & 6th
	PE		120,000		0	0	0	0
	RW		0	Ę	500,000	0	0	0
	CN		0	2	400,000	180,000	0	0
	Total	s	120,000	9	900,000	180,000	0	0

#### 2017 to 2020

## (Project Funds to Nearest Dollar)

MPO/RTPO: RTC	Y Inside	N Outside	September 20, 2016

County: Clark

Agency: Battle Ground

Func Cls	Project Number	PIN	STIP ID	lmp Type	Total Project Length	Environmental Type	RW Required	Begin Termini	End Termini	Total Est. Cost of Project	STIP Amend. No.
14			BG11-08c	03	0.250	CE	Yes	SR 503	W 8th Avenue	50,000	

West Main Left Turn Pocket Re-Alignment

Realign left turn pockets for westbound to southbound at 503 and eastbound to northbound at NW 8th (Safeway); removes westbound left turn pocket west of 8th Ave.

Funding							
Phase	Start Date	Federal Fund Code	ederal Funds	und Code	State Funds	Local Funds	Tota
		Federal Fund Code					
PE	2017		0	CWA	15,000	0	15,00
RW	2018		0	CWA	10,000	0	10,00
CN	2018		0	CWA	25,000	0	25,00
		Project Totals	0		50,000	0	50,000
-	re Schedule Phase	1st	2nd		3rd	4th	5th & 6th
	PE	15,000	0		0	0	(
	RW	0	10,000		0	0	(
	CN	0	25,000		0	0	(
	Tota	ls 15,000	35,000		0	0	(
		F	ederal Funds				
					State Funds	Local Funds	Tota
		otals for Battle Ground	501,000				8,907,80

#### 2017 to 2020

## (Project Funds to Nearest Dollar)

N	IPO/RTPO:	RTC	Y Inside	N Outside				September 20, 2016
	County:	Clark						
	Agency:	C-TRAN						
Func Cls	Project Number	PIN	Total Projec mp Lengt Type	RW Required	Begin Termini	End Termini	Total Est. Cost of Project	STIP Amend. No.

District Wide

District Wide

1,781,250

No

#### ADA Expansion

00

Provide for additional ADA services through the purchase of items such as technology hardware and software to support travel training, transportation services, and mobility management.

CE

0.000

WA-02801

23

Funding							
Phase	Start Date	Federal Fund Code	Federal Funds	State Fund Code	State Funds	Local Funds	Total
ALL	2017	5310	570,000		0	142,500	712,500
ALL	2018	5310	285,000		0	71,250	356,250
ALL	2019	5310	285,000		0	71,250	356,250
ALL	2020	5310	285,000		0	71,250	356,250
		Project Totals	1,425,000		0	356,250	1,781,250
Expenditu	re Schedule						
I	Phase	1s	st	2nd	3rd	4th	5th & 6th
	ALL	712,50	0 :	356,250	356,250	356,250	0
	Tota	s 712,50	0 :	356,250	356,250	356,250	0

#### 2017 to 2020

# (Project Funds to Nearest Dollar)

MPO/RTPO: RTC	Y Inside	N Outside		S	eptember 20, 2016
County: Clark					
Agency: C-TRAN					
Func Project	Total Project Imp Length Environmer	ntal RW Begin	End	Total Est. Cost of	STIP Amend.

Cls	Number	PIN	STIP ID	Туре	Length	Туре	Required	Termini	Termini	Project	No.
00			WA-06224	23	0.000	CE	No	District Wide	District Wide	16,249,250	

#### Bus Replacement

Purchase transit buses. Some of these vehicles will be hybrid. Actual number, size, and type of vehicle to be determined later.

0							
Phase	Start Date	Federal Fund Code	Federal Funds	State Fund Code	State Funds	Local Funds	Total
ALL	2017	5337	150,000		0	37,500	187,500
ALL	2017	5339	7,250,000		0	1,812,500	9,062,500
ALL	2018	5337	75,000		0	18,750	93,750
ALL	2018	5339	585,000		0	146,250	731,250
ALL	2018	CMAQ	720,000		0	180,000	900,000
ALL	2019	5337	75,000		0	18,750	93,750
ALL	2019	5339	585,000		0	146,250	731,250
ALL	2020	5339	585,000		0	146,250	731,250
ALL	2020	5337	75,000		0	18,750	93,750
ALL	2020	CMAQ	1,925,000		0	1,699,250	3,624,250
		Project Totals	12,025,000		0	4,224,250	16,249,250
xpenditu	re Schedule						
F	Phase	1:	st	2nd	3rd	4th	5th & 6th
	ALL	9,250,00	00 1,7	725,000	825,000	4,449,250	0
	Tota	s 9,250,00	00 1,5	725,000	825,000	4,449,250	0

#### 2017 to 2020

## (Project Funds to Nearest Dollar)

N	IPO/RTPO:	RTC		Y	Inside	1	N Outside					September 20, 2016
	County:	Clark										
	Agency:	C-TRAN										
Func Cls	Project Number	PIN	STIP ID	lmp Type	Total Project Length	Environmental Type	RW Required	Begin Termini	End Termin	(	Total Est. Cost of Project	STIP Amend. No.
14			WA-08447	23	9.300	CE	No	I-5	Fisher's	Landing TC 2	262,500	

#### Mill Plain TSP Phase II

Implement traffic signal priority on remaining intersections along Mill Plain between the I-5 Southbound ramps and 164th Ave and to extend traffic signal priority onto 164th to the Fisher's Landing Transit Center.

			Federal Funds				
Phase	Start Date	Federal Fund Code		State Fund Code	State Funds	Local Funds	Total
ALL	2019	CMAQ	195,500		0	67,000	262,500
		Project Totals	195,500		0	67,000	262,500
Expenditur	re Schedule						
F	Phase		1st	2nd	3rd	4th	5th & 6th
	ALL		0	0	195,555	0	0
	Tota	s	0	0	195,555	0	0

#### 2017 to 2020

# (Project Funds to Nearest Dollar)

MPO/RTPO: RTC	Y Inside	N Outside	September 20, 2016
County: Clark			
Agency: C-TRAN			

Fur Cls	c Project Number	PIN	STIP ID	lmp Type	Total Project Length	Environmental Type	RW Required	Begin Termini	End Termini	Total Est. Cost of Project	STIP Amend. No.
11			WA-07324	23	0.000	CE	No	District Wide	District Wide	160,000	

Open Trip Planner and Alerts System

Provide user access to traveler information applications for more accurate trip planning.

			Federal Funds				
Phase	Start Date	Federal Fund Code		State Fund Code	State Funds	Local Funds	Total
ALL	2017	CMAQ	128,000		0	32,000	160,000
		Project Totals	128,000		0	32,000	160,000
Expenditu	re Schedule						
F	Phase		1st	2nd	3rd	4th	5th & 6th
	ALL	160,0	000	0	0	0	0
	Tota	ls 160,0	000	0	0	0	0

#### 2017 to 2020

# (Project Funds to Nearest Dollar)

MPO/RTPO: RTC	Y Inside	N Outside	September 20, 2016
County: Clark			

Agency: C-TRAN

	<sup>-</sup> unc Cls	Project Number	PIN	STIP ID	lmp Type	Total Project Length	Environmental Type	RW Required	Begin Termini	End Termini	Total Est. Cost of Project	STIP Amend. No.
(	00			WA-02798	23	0.000	CE	No	District Wide	District Wide	29,700,000	

Preventative Maintenance

For maintenance of transit assets.

				Federal Funds				
Total	Local Funds	State Funds	State Fund Code		eral Fund Code	Date Feder	se Start	Phase
11,880,000	2,376,000	0		9,504,000	5307	2017	LL	ALL
5,940,000	1,188,000	0		4,752,000	5307	2018	LL	ALL
5,940,000	1,188,000	0		4,752,000	5307	2019	LL	ALL
5,940,000	1,188,000	0		4,752,000	5307	2020	LL	ALL
29,700,000	5,940,000	0		23,760,000	Project Totals			
						lule	diture Schee	xpenditu
5th & 6th	4th	3rd	2nd		1st	lule	diture Scheo Phase	•
	<b>4th</b> 5,940,000	<b>3rd</b> 5,940,000	<b>2nd</b> 940,000		<b>1st</b> 11,880,000	lule		•
5th & 6th				5,9		lule Totals	Phase	•
<b>5th &amp; 6th</b> 0	5,940,000	5,940,000	940,000	5,5 <b>5</b> ,5	11,880,000		Phase	•
<b>5th &amp; 6th</b> 0	5,940,000	5,940,000	940,000	5,9	11,880,000		Phase	•

#### 2017 to 2020

# (Project Funds to Nearest Dollar)

MPO/RTPO: RTC	Y Inside	N Outside	September 20, 2016
County: Clark			

Agency: Camas

Func Cls	Project Number	PIN	STIP ID	lmp Type	Total Project Length	Environmental Type	RW Required	Begin Termini	End Termini	Total Est. Cost of Project	STIP Amend. No.
16	7027(003)		01-2015	04	0.630	CE	Yes	NW 16th Avenue	500' N of NW 25th Ave	7,400,000	

NW Brady Road Improvements

Improve to urban standards with three lanes, sidewalks, storm system, illumination, and utilities.

			Federal Funds				
Phase	Start Date	Federal Fund Code		State Fund Code	State Funds	Local Funds	Total
RW	2017		0		0	800,000	800,000
CN	2019		0	CWA	6,000,000	0	6,000,000
		Project Totals	0		6,000,000	800,000	6,800,000
Expenditu	re Schedule						
I	Phase	1st		2nd	3rd	4th	5th & 6th
	RW	800,000		0	0	0	0
	CN	0		0	6,000,000	0	0
					6,000,000		0

		State Funds	Local Funds	Total
Agency Totals for Camas	0	6,000,000	800,000	6,800,000

#### 2017 to 2020

## (Project Funds to Nearest Dollar)

MPO/RTPO: RTC	Y Inside	N Outside	September 20, 2016
County: Clark			

Agency: Clark Co.

					Total Project					Total Est.	STIP
Func Cls	Project Number	PIN	STIP ID	lmp Type	Length	Environmental Type	RW Required	Begin Termini	End Termini	Cost of Project	Amend. No.
14	4253(014)		WA-08016	28	0.750	CE	Yes	NE 63rd St	NE 78th St	1,775,950	

Highway 99 Pedestrian/Bicycle Improvements

Construct and widen sidewalk, remove or adjust utilities, ADA and APS upgrades, add midblock pedestrian crossing and HAWK signal, enhance bike lane striping, transit stop relocations or upgrades.

Funding							
Phase	Start Date	Federal Fund Code	Federal Funds	State Fund Code	State Funds	Local Funds	Total
RW	2017		0	Ped/Bike Program	150,000	0	150,000
CN	2018	TAP(UL)	200,000	TIB	220,000	0	420,000
CN	2018	STP(UL)	200,000	Ped/Bike Program	575,000	80,950	855,950
		Project Totals	400,000		945,000	80,950	1,425,950
Expenditu	re Schedule						
I	Phase	1st		2nd	3rd	4th	5th & 6th
	RW	200,000		190,000	0	0	0
	CN	0		660,000	615,950	0	0
	Total	ls 200,000		850,000	615,950	0	0

#### 2017 to 2020

## (Project Funds to Nearest Dollar)

MPO/RTPO: RTC	Y Inside	N Outside	Se	eptember 20, 2016
County: Clark				
Agency: Clark Co.				
	Total Project		Total Est	STID

Func Cls	Project Number	PIN	STIP ID	lmp Type	Project Length	Environmental Type	RW Required	Begin Termini	End Termini	Total Est. Cost of Project	STIP Amend. No.
17	4201(002)		WA-04796	08	0.560	DCE	Yes	NE 154th Street	NE 164th Street	25,223,100	

NE 10th Avenue (NE 154 to NE 164th Street)

Construct a bridge over Whipple Creek and associated approaches. Road improvements include two travel lanes, intersection improvements, sidewalk, and bicycle lanes. Drainage and stormwater treatment throughout the project area and addressing required environmental mitigation. Sewer lines will also be installed.

Funding							
Phase	Start Date	Federal Fund Code	Federal Funds	State Fund Code	State Funds	Local Funds	Total
CN	2017		0		0	17,512,890	17,512,890
CN	2019	STP(UL)	1,840,000		0	0	1,840,000
		Project Totals	1,840,000		0	17,512,890	19,352,890
Expenditu	ire Schedule						
I	Phase		1st	2nd	3rd	4th	5th & 6th
	CN	8,457,0	9,	019,890	1,876,000	0	0
	Total	s 8,457,0	9,	019,890	1,876,000	0	0

#### 2017 to 2020

## (Project Funds to Nearest Dollar)

MPO/RTPO: RTC	Y Inside	N Outside	September 20, 2016
County: Clark			
Agency: Clark Co.			

	<sup>:</sup> unc Cls	Project Number	PIN	STIP ID	lmp Type	Total Project Length	Environmental Type	RW Required	Begin Termini	End Termini	Total Est. Cost of Project	STIP Amend. No.
1	6	4430(005)		WA-07326	04	0.640	CE	Yes	NE 50th Avenue Vicinity	NE 72nd Avenue Vicinity	8,374,000	

NE 119th Street (NE 50th Avenue to NE 72nd Avenue)

This project will improve NE 119th Street to a three-lane minor arterial standard, adding a continuous center turn lane, bicycle lanes, sidewalks, drainage and mitigation. Utilities will be installed and/or improved.

Funding							
Phase	Start Date	Federal Fund Code	Federal Funds	State Fund Code	State Funds	Local Funds	Total
CN	2017		0		0	4,778,000	4,778,000
CN	2018	STP(UL)	1,885,000		0	0	1,885,000
		Project Totals	1,885,000		0	4,778,000	6,663,000
Expenditu	re Schedule						
I	Phase	15	st	2nd	3rd	4th	5th & 6th
	CN	4,250,00	0 2,	413,000	0	0	0
	Total	s 4,250,00	0 2,	413,000	0	0	0

#### 2017 to 2020

## (Project Funds to Nearest Dollar)

N	IPO/RTPO: RTC	Y Inside	1	N Outside				September 20, 2016
	County: Clark							
	Agency: Clark Co.							
Func	Project	Total Project	Environmental	RW	Begin	End	Total Est.	STIP

Func	Project Number	PIN	STIP ID	imp Type	Length	Environmental Type	RW Required	Begin Termini	End Termini	Cost of Project	Amend. No.
17			WA-08889	03	1.330	CE	Yes	NE 87th Ave	NE 112th Ave	12,301,000	

#### NE 119th Street East

Improve road to a standard four lane road with center turn lane, sidewalks, bike lanes, stormwater collection/treatment, and environmental mitigation/improvements. Utilities will be installed and/or improved.

Funding							
Phase	Start Date	Federal Fund Code	Federal Funds	State Fund Code	State Funds	Local Funds	Total
CN	2018		0		0	5,277,000	5,277,000
CN	2020	STP(UL)	3,100,000		0	0	3,100,000
		Project Totals	3,100,000		0	5,277,000	8,377,000
Expenditu	re Schedule						
F	Phase		1st	2nd	3rd	4th	5th & 6th
	CN		0	0	4,000,000	4,377,000	0
	Tota	S	0	0	4,000,000	4,377,000	0

#### 2017 to 2020

# (Project Funds to Nearest Dollar)

MPO/RTPO: RTC	Y Inside	N Outside	Se	eptember 20, 2016
County: Clark				
Agency: Clark Co.				
	Total Project		Total Est	STID

	Project Number	PIN	STIP ID	lmp Type	Length	Environmental Type	RW Required	Begin Termini	End Termini	Cost of Project	Amend. No.
07			WA-09401	05	2.470	CE	Yes	SR-500	MP 2.47	2,378,000	

#### NE Blair Road

Resurface road, install guardrail and bridge rail, signing, striping and slide mitigation.

Phase	Start Date	Federal Fund Code	Federal Funds	State Fund Code	State Funds	Local Funds	Total
CN	2020	STP(R)	1,000,000		0	1,050,000	2,050,000
		Project Totals	1,000,000		0	1,050,000	2,050,000
Expenditu	re Schedule						
F	Phase		1st	2nd	3rd	4th	5th & 6th
	CN		0	0	0	2,050,000	0
	Tota	ls	0	0	0	2,050,000	0

#### 2017 to 2020

## (Project Funds to Nearest Dollar)

MPO/RTPO: RTC	Y Inside	N Outside	September 20, 2016
County: Clark			
Agency: Clark Co.			
	Total		

Func Cls	Project Number Pl	IN	STIP ID	lmp Type	Project Length	Environmental Type	RW Required	Begin Termini	End Termini	Total Est. Cost of Project	STIP Amend. No.
14	9906(046)		WA-07322	44	15.200	CE	No	NW 139th St	Padden Pkwy	1,155,000	

Signal Timing, Evaluation, Verification and Enhancement

Install Intelligent Transportation System (ITS) devices, collect and analyze data in real-time. Construction will be in two phases. Phase 1 by Agency Forces will purchase and install controller software and firmware. Phase 2 will be competitively bid and include remainder of work including Bluetooth devices, data analysis and report design.

			Federal Funds				
Phase	Start Date	Federal Fund Code		State Fund Code	State Funds	Local Funds	Total
CN	2018	CMAQ	697,700		0	174,425	872,125
		Project Totals	697,700		0	174,425	872,125
Expenditu	re Schedule						
F	Phase		1st	2nd	3rd	4th	5th & 6th
	CN		0	760,000	0	0	0
	Tota	ls	0	760,000	0	0	0

#### 2017 to 2020

# (Project Funds to Nearest Dollar)

MPO/RTPO: RTC	Y Inside	N Outside		S	eptember 20, 2016
County: Clark					
Agency: Clark Co.					
Func Project	Total Project Imp Length Environme	ental RW Begin	End	Total Est. Cost of	STIP Amend.

Cls	Number	PIN	STIP ID	туре	Length	Туре	Required	Termini	Termini	Project	No.
16			WA-09366	44	11.250	CE	No	NE 25th Ave	NE Ward Rd	460,000	

Signal Timing, Evaluation, Verification, Enhancement - Phase 2

Add ITS Devices to additional county intersections, develop performance reports and improve connection to regional data warehouse

			Federal Funds				
Phase	Start Date	Federal Fund Code		State Fund Code	State Funds	Local Funds	Total
PE	2020	CMAQ	102,000		0	35,000	137,000
CN	2020	CMAQ	240,000		0	83,000	323,000
		Project Totals	342,000		0	118,000	460,000
Expenditu	re Schedule						
•							
	Phase		1st	2nd	3rd	4th	5th & 6th
	Phase PE		<b>1st</b> 0	<b>2nd</b> 0	<b>3rd</b> 0	4th 137,000	<b>5th &amp; 6th</b> 0

		State Funds	Local Funds	Total
Agency Totals for Clark Co.	9,264,700	945,000	28,991,265	39,200,965

#### 2017 to 2020

#### (Project Funds to Nearest Dollar)

MPO/RTPO: RTC	Y Inside	N Outside	September 20, 2016
---------------	----------	-----------	--------------------

County: Clark

Agency: Port of Ridgefield

Funding

					Total Project					Total Est.	STIP
Func Cls	Project Number	PIN	STIP ID	lmp Type	Length	Environmental Type	RW Required	Begin Termini	End Termini	Cost of Project	Amend. No.
07	1085(004)		WA-02739	22	0.340	CE	Yes	Division St.	Main St.	17,809,000	

Pioneer Street Railroad Overpass

Construct third phase of vehicle/pedestrian overpass over the BNSF Railway (BNSF) north-south mainline in the City of Ridgefield, Washington, and removal of two existing grade crossings. Major work elements will be over-crossing structure, retaining walls, new roadway, curbs and sidewalks, illumination, traffic signal, storm sewers and replacement of lift station. Phase I of this project includes approximately 200' of Pioneer Street west of Main Ave. adjacent to Overlook Park. Phase II of the project includes approximately 850' approach road on west side of project. Phase III includes the construction of the over-crossing structure.

Phase	Start Date	Federal Fund Code	Federal Funds	State Fund Code	State Funds	Local Funds	Total
CN	2018	STP(R)	2,000,000	CWA	7,468,000	932,000	10,400,000
CN	2018	Discretionary	900,000		0	0	900,000
		Project Totals	2,900,000		7,468,000	932,000	11,300,000
Expenditu	re Schedule						
I	Phase	1	lst	2nd	3rd	4th	5th & 6th
	CN		0 11,	300,000	0	0	0
	Tota	ls	0 11,	300,000	0	0	0
			Fodoral Funde				

	Federal Funds			
		State Funds	Local Funds	Total
Agency Totals for Port of Ridgefield	2,900,000	7,468,000	932,000	11,300,000

#### 2017 to 2020

### (Project Funds to Nearest Dollar)

MPO/RTPO: RTC	Y Inside	N Outside	September 20, 2016
---------------	----------	-----------	--------------------

County: Clark

Agency: Port of Vancouver

				Total Project					Total Est.	STIP
Func Cls	Project Number PIN	STIP ID	lmp Type	Length	Environmental Type	RW Required	Begin Termini	End Termini	Cost of Project	Amend. No.
4.4	1350(024)	WA-05750	28	0.330	05	No	Port Office	Gateway Av.	893,811	

#### Port Connector Bike/Ped Path

Construct a multimodal path. Project will include raised platform, landscaping, street furniture, and signage.

Phase         Start Date         Federal         Fund Code         State Fund Code         State Funds         Local Funds           CN         2019         CMAQ         400,000         0         300,00	
	00 700,000
CN 2019 TAP(UL) 100,000 0	0 100,000
Project Totals 500,000 0 300,00	00 800,000
Expenditure Schedule	
Phase 1st 2nd 3rd 4th	5th & 6th
CN 0 0 800,000 0	0
Totals 0 0 800,000 0	0

#### 2017 to 2020

### (Project Funds to Nearest Dollar)

MPO/RTPO: RTC	Y Inside	N Outside	September 20, 2016
---------------	----------	-----------	--------------------

County: Clark

Agency: Port of Vancouver

Fur Cls	c Project Number	PIN	STIP ID	lmp Type	Total Project Length	Environmental Type	RW Required	Begin Termini	End Termini	Total Est. Cost of Project	STIP Amend. No.
00			WA-08555	44	7.000	EA	No	Port of Vancouver	Port of Vancouver	16,300,000	

West Vancouver Freight Access Grain Track Unit Train Improvements

Add several spurs to the existing rail facility in order to facilitate expansion of grain offloading capacity within the port property.

				Federal Funds				
Phase	Start Date	Federal	Fund Code		State Fund Code	State Funds	Local Funds	Total
CN	2017			0	FMSIB	1,000,000	13,400,000	14,400,000
CN	2017			0	CWA	1,900,000	0	1,900,000
		Pre	oject Totals	0		2,900,000	13,400,000	16,300,000
Expenditu	re Schedule							
F	Phase		1st		2nd	3rd	4th	5th & 6th
	CN		16,300,000		0	0	0	0
	Total	s	16,300,000		0	0	0	0

	Federal Funds			
		State Funds	Local Funds	Total
Agency Totals for Port of Vancouver	500,000	2,900,000	13,700,000	17,100,000

#### 2017 to 2020

### (Project Funds to Nearest Dollar)

N	IPO/RTPO:	RTC		Y	Inside	I	N Outside				September 20, 2016
	County:	Clark									
	Agency:	RTC									
Func Cls	Project Number	PIN	STIP ID	lmp Type	Total Project Length	Environmental Type	RW Required	Begin Termini	End Termini	Total Est. Cost of Project	STIP Amend. No.
00			WA-08654	18	0.000	CE	No	County Wide	County Wide	1,213,873	

#### UPWP & CMP Support

Support work elements of the Unified Planning Work Program (UPWP), including Congestion Management Process (CMP).

unung							
Phase	Start Date	Federal Fund Code	Federal Funds	State Fund Code	State Funds	Local Funds	Total
PE	2018	STP(UL)	255,000		0	39,798	294,798
PE	2018	STP(R)	45,000		0	7,023	52,023
PE	2019	STP(UL)	300,000		0	46,821	346,821
PE	2019	STP(R)	50,000		0	7,803	57,803
PE	2020	STP(UL)	340,000		0	53,064	393,064
PE	2020	STP(R)	60,000		0	9,364	69,364
		Project Totals	1,050,000		0	163,873	1,213,873
Expenditu	re Schedule						
I	Phase		1st	2nd	3rd	4th	5th & 6th
	PE		0	346,821	404,624	462,428	0
	Tota	ls	0	346,821	404,624	462,428	0

#### 2017 to 2020

### (Project Funds to Nearest Dollar)

N	IPO/RTPO:	RTC		Υlı	nside	Ν	Outside				September 20, 2016
	County:	Clark									
	Agency:	RTC									
Func Cls	Project Number	PIN	STIP ID	P	Γotal Project ₋ength	Environmental Type	RW Required	Begin Termini	End Termini	Total Est. Cost of Project	STIP Amend. No.
00			WA-09454	18		CE	No	County Wide	County Wide	173,410	

Urban Freeway Corridors Operations Study

Analyze near-term operational and system management improvements on freeways in the Vancouver region that could serve to make the transportation system operate more efficiently and predictably.

			Federal Funds				
Phase	Start Date	Federal Fund Code		State Fund Code	State Funds	Local Funds	Total
PE	2020	STP(UL)	150,000		0	23,410	173,410
		Project Totals	150,000		0	23,410	173,410
Expenditur	re Schedule						
F	Phase		1st	2nd	3rd	4th	5th & 6th
	PE		0	0	0	173,410	0
	Tota	S	0	0	0	173,410	0

#### 2017 to 2020

### (Project Funds to Nearest Dollar)

М	IPO/RTPO:	RTC		Y	Inside	1	N Outside					September 20, 2016
	County:	Clark										
	Agency:	RTC										
Func Cls	Project Number	PIN	STIP ID	lmp Type	Total Project Length	Environmental Type	RW Required	Begin Termini	End Term	iini	Total Est. Cost of Project	STIP Amend. No.
00			WA-08655	18	0.000	CE	No	County Wide	Coun	nty Wide	1,104,047	

VAST/TSMO Coordination and Management

Coordination and management of regional Intelligent Transportation Systems, transportation operations, and transportation data archive.

Agency Totals for RTC

Funding			Federal Funds				
Phase	Start Date	Federal Fund Code	reuerai runus	State Fund Code	State Funds	Local Funds	Total
PE	2018	STP(UL)	355,000		0	55,405	410,405
PE	2019	STP(UL)	275,000		0	42,919	317,919
PE	2020	STP(UL)	325,000		0	50,723	375,723
		Project Totals	955,000		0	149,047	1,104,047
Expenditu	re Schedule						
I	Phase		1st	2nd	3rd	4th	5th & 6th
	PE		0	410,405	317,919	375,723	0
	Total	ls	0	410,405	317,919	375,723	0
			Federal Funds				
					State Funds	Local Funds	Total

2,155,000

0

336,330

2,491,330

#### 2017 to 2020

### (Project Funds to Nearest Dollar)

MPO/RTPO: RTC	Y Inside	N Outside	September 20, 2016
County: Clark			

Agency: Vancouver

Func Cls	Project Number	PIN	STIP ID	lmp Type	Total Project Length	Environmental Type	RW Required	Begin Termini	End Termini	Total Est. Cost of Project	STIP Amend. No.
16	9906(047)		WA-08176	28	0.200	CE	No	G Street	Clark College Entrance	1,075,100	

BRT Corridor Fort Vancouver Way/Mcloughlin Sidewalk Infill and Pedestrian Signal Upgrade

Install sidewalks, curb ramps, and HAWK signal in the vicinity of Clark College in order to provide improved pedestrian access to proposed BRT along Fort Vancouver Way.

			Federal Funds				
Phase	Start Date	Federal Fund Code		State Fund Code	State Funds	Local Funds	Total
CN	2019	CMAQ	821,800		0	128,300	950,100
		Project Totals	821,800		0	128,300	950,100
Expenditu	re Schedule						
I	Phase		1st	2nd	3rd	4th	5th & 6th
	CN		0	0	950,100	0	0
	Tota	s	0	0	950,100	0	0

#### 2017 to 2020

### (Project Funds to Nearest Dollar)

MPO/RTPO: RTC	Y Inside	N Outside	September 20, 2016

County: Clark

Agency: Vancouver

Func Cls	Project Number	PIN	STIP ID	lmp Type	Total Project Length	Environmental Type	RW Required	Begin Termini	End Termini	Total Est. Cost of Project	STIP Amend. No.
19	9906(041)		WA-04778	28	0.500	CE	Yes	Fourth Plain Blvd	27th Street	1,042,000	

Fourth Plain Subarea Sidewalk Infill Project

Improve pedestrian facilities along Neals Lane and Rossiter Lane in the vicinity of Fourth Plain Boulevard.

			Federal Funds				
Phase	Start Date	Federal Fund Code		State Fund Code	State Funds	Local Funds	Total
CN	2018	CMAQ	380,000		0	59,000	439,000
		Project Totals	380,000		0	59,000	439,000
Expenditu	re Schedule						
F	Phase		1st	2nd	3rd	4th	5th & 6th
	CN		0	439,000	0	0	0
	Tota	ls	0	439,000	0	0	0

#### 2017 to 2020

### (Project Funds to Nearest Dollar)

MPO/RTPO: RTC	Y Inside	N Outside	September 20, 2016

County: Clark

Agency: Vancouver

Func Cls	Project Number	PIN	STIP ID	lmp Type	Total Project Length	Environmental Type	RW Required	Begin Termini	End Termini	Total Est. Cost of Project	STIP Amend. No.
14	4242(025)		WA-04116	21	0.050	DCE	Yes	NE 104th Avenue	NE Chkalov Drive	4,590,000	

Mill Plain Blvd. - 104th to NE Chkalov Dr.

Safety improvement project that includes signal improvements, access management, channelization, and realignment of 104th Avenue.

Phase	Start Date	Federal Fund Code	Federal Funds	State Fund Code	State Funds	Local Funds	Total
CN	2019	STP(UL)	2,000,000		0	320,000	2,320,000
		Project Totals	2,000,000		0	320,000	2,320,000
xpenditu	re Schedule						
F	Phase		1st	2nd	3rd	4th	5th & 6th
	CN		0	0	2,320,000	0	0
,	Total	s	0	0	2,320,000	0	0

#### 2017 to 2020

### (Project Funds to Nearest Dollar)

MPO/RTPO: RTC	Y Inside	N Outside	September 20, 2016
County: Clark			
•			

Agency: Vancouver

Func Cls	Project Number	PIN	STIP ID	lmp Type	Total Project Length	Environmental Type	RW Required	Begin Termini	End Termini	Total Est. Cost of Project	STIP Amend. No.
14			WA-08177	44	4.300	CE	No	Andresen Road	155th Avenue	97,600	

Mill Plain Boulevard Arrival on Green Improvement Project

Install signal equipment at multiple signalized intersections along Mill Plain Boulevard from Andresen to 155th Avenue. The new equipment help improve signal coordination along the corridor.

			Federal Funds				
Phase	Start Date	Federal Fund Code		State Fund Code	State Funds	Local Funds	Total
CN	2018	CMAQ	72,700		0	24,900	97,600
		Project Totals	72,700		0	24,900	97,600
Expenditu	re Schedule						
F	Phase		1st	2nd	3rd	4th	5th & 6th
	CN		0	97,600	0	0	0
	Tota		0	97,600	0	0	

#### 2017 to 2020

# (Project Funds to Nearest Dollar)

MPO/RTPO: RTC	Y Inside	N Outside	September 20, 2016
County: Clark			

Agency: Vancouver

Func Cls	Project Number	PIN	STIP ID	lmp Type	Total Project Length	Environmental Type	RW Required	Begin Termini	End Termini	Total Est. Cost of Project	STIP Amend. No.
16	4421(004)		WA-09381	04	1.000	CE	Yes	NE 49th Street	NE Fourth Plain Boulevard	21,500,000	

NE 137th Ave Corridor Completion

Widen to 3 lanes with roundabouts, bike lanes, and sidewalks.

Federal Fund Code STP(UL) Project Totals	Federal Funds 950,000 950,000	State Fund Code	State Funds 0 0	Local Funds 4,450,000 4,450,000	Total 5,400,000 5,400,000
STP(UL)			0	4,450,000	5,400,000
· · · ·					5,400,000
Project Totals	950,000		0	4,450,000	5,400,000
	1st	2nd	3rd	4th	5th & 6th
	0	0	0	5,400,000	0
	0	0	0	5,400,000	0
		-			

	Federal Funds			
		State Funds	Local Funds	Total
Agency Totals for Vancouver	4,224,500	0	4,982,200	9,206,700

#### 2017 to 2020

### (Project Funds to Nearest Dollar)

MPO/RTPO: RTC	Y Inside	N Outside	September 20, 2016

County: Clark

Agency: Washougal

						Total Project					Total Est.	STIP
	unc Is	Project Number	PIN	STIP ID	lmp Type	Length	Environmental Type	RW Required	Begin Termini	End Termini	Cost of Project	Amend. No.
1	4	7071(002)		WA-01574	04	0.100	CE	Yes	32nd Street	32nd Street	1,728,361	

Evergreen Way/32nd Street Improvements

Reconstruct intersection at Evergreen and 32nd St. including new signal, widened thru and turn lanes, new bike lanes, pedestrian facilities, median installations, new pavement, and utilities.

			Federal Funds				
Phase	Start Date	Federal Fund Code		State Fund Code	State Funds	Local Funds	Total
CN	2018	STP(UL)	850,000		0	597,000	1,447,000
		Project Totals	850,000		0	597,000	1,447,000
Expenditu	re Schedule						
F	Phase		1st	2nd	3rd	4th	5th & 6th
	CN		0 1,	447,000	0	0	0
	Tota	8	0 1.	447,000	0	0	0

#### 2017 to 2020

### (Project Funds to Nearest Dollar)

MPO/RTPO: RTC	Y Inside	N Outside	September 20, 2016

County: Clark

Agency: Washougal

					Total Project					Total Est.	STIP
Func	Project			Imp	Length	Environmental	RW	Begin	End	Cost of	Amend.
	Number	DIN		Turner		T	Described	Tennelini	Tammalual	Ductor	Na
Cls	Number	PIN	STIP ID	Туре		Туре	Required	Termini	Termini	Project	No.

#### Jemtegaard Trail Improvements

Construct off site path, pedestrian bridge, and sidewalk for bicyclists and pedestrians to and from Jemtegaard Middle School and neighborhoods to the north.

			Federal Funds				
Phase	Start Date	Federal Fund Code		State Fund Code	State Funds	Local Funds	Total
CN	2017	SRTS	451,000		0	158,600	609,600
		Project Totals	451,000		0	158,600	609,600
Expenditu	re Schedule						
F	Phase	1	st	2nd	3rd	4th	5th & 6th
	CN	609,6	00	0	0	0	0
	Total	ls 609,6	00	0	0	0	

	Federal Funds			
		State Funds	Local Funds	Total
Agency Totals for Washougal	1,301,000	0	755,600	2,056,600

#### 2017 to 2020

### (Project Funds to Nearest Dollar)

MPO/RTPO: RTC	Y Inside	N Outside	September 20, 2016
---------------	----------	-----------	--------------------

County:

Agency: Western Federal Lands

					Total Project					Total Est.	STIP
Func Cls	Project Number	PIN	STIP ID	lmp Type	Length	Environmental Type	RW Required	Begin Termini	End Termini	Cost of Project	Amend. No.
07			WA-08059	28	0.420	DCE	Yes	370' S. of City Limits	Near NE 291st St.	3,654,128	

Main Avenue Access Improvements

Construct paved multi-use pathway for pedestrians and cyclists along Main Avenue, including bridge over Gee Creek.

			Federal Funds				
Phase	Start Date	Federal Fund Code		State Fund Code	State Funds	Local Funds	Total
CN	2017	TAP(R)	148,000		0	2,910,352	3,058,352
		Project Totals	148,000		0	2,910,352	3,058,352
Expenditu	re Schedule						
•	re Schedule Phase		1st	2nd	3rd	4th	5th & 6th
•		3,058		<b>2nd</b> 0	<b>3rd</b> 0	<b>4th</b> 0	<b>5th &amp; 6th</b> 0

	Federal Funds			
		State Funds	Local Funds	Total
Agency Totals for Western Federal Lands	148,000	0	2,910,352	3,058,352

#### 2017 to 2020

# (Project Funds to Nearest Dollar)

MPO/RTPO: RTC	Y Inside	N Outside	September 20, 2016

County:

Agency: WSDOT - SW

				Total Proje	ct				Total Est.	STIP
Func	Project			Imp Leng		RW	Begin	End	Cost of	Amend.
Cls	Number	PIN	STIP ID	Туре	Туре	Required	Termini	Termini	Project	No.

Asphalt/Chip Seal Preservation Southwest Washingtion Regional Transportation Council - MPO

Resurface the roadway with chip seal or hot mix asphalt.

Total	Local Funds	State Funds	State Fund Code	Federal Funds	Federal Fund Code	Start Date	Phase
65,405	8,209	0		57,196	NHPP	2017	PE
148,042	0	0		148,042	STP	2017	PE
100,697	3,873	0		96,824	NHPP	2018	PE
66,386	2,554	0		63,832	STP	2019	PE
295,051	11,348	0		283,703	NHPP	2020	PE
2,018,493	59,372	0		1,959,121	NHPP	2017	CN
1,009,470	0	0		1,009,470	STP	2017	CN
372,137	36,830	0		335,307	NHPP	2018	CN
1,506,160	0	0		1,506,160	STP	2018	CN
2,863,657	56,150	0		2,807,507	NHPP	2019	CN
2,305,163	45,200	0		2,259,963	STP	2020	CN
10,750,661	223,536	0		10,527,125	Project Totals		

### 2017 to 2020

# (Project Funds to Nearest Dollar)

MPO/RTPO:	RTC	Y Inside	N Outside			September 20, 2016
County:						
Agency:	WSDOT - SW					
	Expenditure Schedule					
	Phase	1st	2nd	3rd	4th	5th & 6th
	PE	213,447	100,697	66,386	295,051	0
	CN	3,027,963	1,878,297	2,863,657	2,305,163	0
	Totals	3,241,410	1,978,994	2,930,043	2,600,214	0

#### 2017 to 2020

# (Project Funds to Nearest Dollar)

MPO/RTPO: RTC	Y Inside	N Outside	September 20, 2016

County:

Agency: WSDOT - SW

Fu Cl	nc Project s Number	PIN	STIP ID	Р	ſotal Project ₋ength	Environmental Type	RW Required	Begin Termini	End Termini	Total Est. Cost of Project	STIP Amend. No.
00		400018Q	400018Q06	44		CE	No	N/A	N/A	200,000	

Centralized Signal System - Joint ATMS throughout Clark County

Purchase and implement a signal controller application that will operate with our partners' assets and equipment.

			Federal Funds				
Phase	Start Date	Federal Fund Code		State Fund Code	State Funds	Local Funds	Total
CN	2019	CMAQ	149,000		0	51,000	200,000
		Project Totals	149,000		0	51,000	200,000
Expenditu	re Schedule						
I	Phase		1st	2nd	3rd	4th	5th & 6th
	CN		0	0	200,000	0	0
	Tota	ls	0	0	200,000	0	0

#### 2017 to 2020

### (Project Funds to Nearest Dollar)

MPO/RTPO: RTC	Y Inside	N Outside	September 20, 2016
---------------	----------	-----------	--------------------

County:

Agency: WSDOT - SW

					Total Project					Total Est.	STIP
Func Cls	Project Number	PIN	STIP ID	lmp Type	Length	Environmental Type	RW Required	Begin Termini	End Termini	Cost of Project	Amend. No.
14		400019Q	400019Q06	44	0.000	CE	No	0.00	0.00	450,000	

Centralized Signal System Enhancements

Expand/enhance ATMS capabilities at various intersections within WSDOT's signalized principal arterial corridors

			Federal Funds				
Phase	Start Date	Federal Fund Code		State Fund Code	State Funds	Local Funds	Total
PE	2020	CMAQ	48,000		0	17,000	65,000
CN	2020	CMAQ	287,000		0	98,000	385,000
		Project Totals	335,000		0	115,000	450,000
Expenditu	re Schedule						
F	Phase		1st	2nd	3rd	4th	5th & 6th
	PE		0	0	0	65,000	0
	CN		0	0	0	385,000	0
	Total	s	0	0	0	450,000	0

#### 2017 to 2020

### (Project Funds to Nearest Dollar)

MPO/RTPO: RTC	Y Inside	N Outside	September 20, 2016
---------------	----------	-----------	--------------------

County:

Agency: WSDOT - SW

						Total Project					Total Est.	STIP
	Func Cls	Project Number	PIN	STIP ID	lmp l Type	Length	Environmental Type	RW Required	Begin Termini	End Termini	Cost of Project	Amend. No.
-	11		400017C	400017C06	06		CE	No	various	various	3,800,000	

I-205 and I-5 Pavement Rehabilitation

This project will remove and replace deteriorating concrete panels on I-205 between MP 26.59 and 37.16 and on I-5 between I-205 and NE 179th Street, and will grind and inlay shoulders and selected ramps on I-205, I-5, and SR14.

			Federal Funds				
Phase	Start Date	Federal Fund Code		State Fund Code	State Funds	Local Funds	Total
CN	2017	NHPP	3,724,000		0	76,000	3,800,000
		Project Totals	3,724,000		0	76,000	3,800,000
Expenditu	re Schedule						
F	Phase	1st		2nd	3rd	4th	5th & 6th
	CN	3,800,000		0	0	0	0
	Total	s 3,800,000		0	0	0	0

#### 2017 to 2020

### (Project Funds to Nearest Dollar)

MPO/RTPO: RTC	Y Inside	N Outside	September 20, 2016
---------------	----------	-----------	--------------------

County:

Agency: WSDOT - SW

				Tot Pro	tal oject				Total Est.	STIP
Func Cls	Project Number	PIN	STIP ID	lmp Ler Type	ngth Environmental Type	RW Required	Begin Termini	End Termini	Cost of Project	Amend. No.
11		400019I	400019106	21	CE	No	Various	Various	4,175,150	

I-205 and SR 14 - Corridor Safety Improvements

Improve safety in the urban area with signing, striping, ramp metering, active lane management, or variable speeds.

		Federal Funds				
Start Date	Federal Fund Code		State Fund Code	State Funds	Local Funds	Total
2019	HSIP	372,624		0	15,526	388,150
2020	STP	3,711,260		0	75,740	3,787,000
	Project Totals	4,083,884		0	91,266	4,175,150
ire Schedule						
Phase		1st	2nd	3rd	4th	5th & 6th
PE		0	0	372,624	0	0
CN		0	0	0	3,787,000	0
Total	s	0	0	372,624	3,787,000	0
	2019 2020 rre Schedule Phase PE CN	2019 HSIP 2020 STP Project Totals re Schedule Phase PE	Start Date         Federal         Fund Code           2019         HSIP         372,624           2020         STP         3,711,260           Project Totals         4,083,884           re Schedule         Phase         1st           PE         0         0	Start Date         Federal         Fund Code         State Fund Code           2019         HSIP         372,624           2020         STP         3,711,260           Project Totals         4,083,884           re Schedule         Phase         1st         2nd           PE         0         0         0         0           CN         0         0         0         0	Start Date         Federal         Fund Code         State Fund Code         State Funds           2019         HSIP         372,624         0           2020         STP         3,711,260         0           Project Totals         4,083,884         0           re Schedule         Phase         1st         2nd         372,624           PE         0         0         372,624         0         0         0         0           CN         0         0         0         0         0         0         0	Start Date         Federal         Fund Code         State Fund Code         State Funds         Local Funds           2019         HSIP         372,624         0         15,526           2020         STP         3,711,260         0         75,740           Project Totals         4,083,884         0         91,266           re Schedule         Phase         1st         2nd         3rd         4th           PE         0         0         372,624         0         0         3,787,000

#### 2017 to 2020

### (Project Funds to Nearest Dollar)

MPO/RTPO: RTC	Y Inside	N Outside	September 20, 2016
---------------	----------	-----------	--------------------

County:

Agency: WSDOT - SW

Func Cls	Project Number	PIN	STIP ID	lmp Type	Total Project Length	Environmental Type	RW Required	Begin Termini	End Termini	Total Est. Cost of Project	STIP Amend. No.
11	0051(299)	400518T	400518T06	40	0.270	CE	No	0	0.27	6,658,568	

I-5/NB Interstate Bridge - South Tower Trunnion Replacement

Replace the lift span trunnion shaft on the south tower. This includes WSDOT's portion of 50% of the total, which is shared with ODOT.

			Federal Funds				
Phase	Start Date	Federal Fund Code		State Fund Code	State Funds	Local Funds	Total
CN	2018	NHPP	2,450,000		0	50,000	2,500,000
CN	2019	NHPP	2,817,077		0	57,491	2,874,568
		Project Totals	5,267,077		0	107,491	5,374,568
Expenditu	re Schedule						
F	Phase		1st	2nd	3rd	4th	5th & 6th
	CN		0 2,	500,000	2,874,568	0	0
	Tota	s	0 2,	500,000	2,874,568	0	0

#### 2017 to 2020

# (Project Funds to Nearest Dollar)

MPO/RTPO: RTC	Y Inside	N Outside	September 20, 2016
---------------	----------	-----------	--------------------

County:

Agency: WSDOT - SW

					Total Project					Total Est.	STIP	
Func Cls	Project Number	PIN	STIP ID	lmp Type	Length	Environmental Type	RW Required	Begin Termini	End Termini	Cost of Project	Amend. No.	
01	0051(300)	400516S	400516S06	44	0.770	CE	No	15.04	15.81	3,900,000		

I-5/Ridgefield Port of Entry - Scale House Reconstruction

Rehabilitate the existing scale house and upgrade the inspection pits at the Port of Entry on I-5 NB.

			Federal Funds				
Phase	Start Date	Federal Fund Code		State Fund Code	State Funds	Local Funds	Total
CN	2017	NHPP	1,135,812		0	23,180	1,158,992
CN	2018	NHPP	2,294,188		0	46,820	2,341,008
		Project Totals	3,430,000		0	70,000	3,500,000
Expenditu	re Schedule						
I	Phase	1st	t	2nd	3rd	4th	5th & 6th
	CN	1,158,992	2 2,3	341,008	0	0	0
	Total	s 1,158,992	2 2,3	341,008	0	0	0

#### 2017 to 2020

# (Project Funds to Nearest Dollar)

MPO/RTPO: RTC	Y Inside	N Outside	September 20, 2016

County:

Agency: WSDOT - SW

					Total Project					Total Est.	STIP
Func Cls	Project Number	PIN	STIP ID	lmp Type	Length	Environmental Type	RW Required	Begin Termini	End Termini	Cost of Project	Amend. No.
11		400517B	400517B06	06	0.250	CE	No	19.83	20.08	877,330	

I-5/SB North Fork Lewis River Bridge - Resurfacing

Rehabilitate the bridge deck and joints.

		Federal Funds				
Start Date	Federal Fund Code		State Fund Code	State Funds	Local Funds	Total
2017	NHPP	729,708		0	14,892	744,600
	Project Totals	729,708		0	14,892	744,600
re Schedule						
Phase	1st		2nd	3rd	4th	5th & 6th
CN	744,600		0	0	0	0
Tota	ls 744,600		0	0	0	0
	2017 re Schedule Phase CN	2017 NHPP Project Totals re Schedule Phase 1st CN 744,600	Start Date         Federal         Fund Code           2017         NHPP         729,708           Project Totals         729,708           Project Totals         729,708           CN         1st           CN         744,600	Start DateFederalFund CodeState Fund Code2017NHPP729,708Project Totals729,708Phase1st2ndCN744,6000	Start DateFederal Fund CodeState Fund CodeState Funds2017NHPP729,7080Project Totals729,7080re ScheduleIst2nd3rdCN744,60000	Start DateFederal Fund CodeState Fund CodeState FundsLocal Funds2017NHPP729,708014,892Project Totals729,708014,892Phase1st2nd3rd4thCN744,600000

#### 2017 to 2020

### (Project Funds to Nearest Dollar)

MPO/RTPO: RTC	Y Inside	N Outside	September 20, 2016

County:

Agency: WSDOT - SW

_	Func Cls	Project Number	PIN	STIP ID	lmp Type	Total Project Length	Environmental Type	RW Required	Begin Termini	End Termini	Total Est. Cost of Project	STIP Amend. No.
	01	0005(016)	400517W	400517W06	06	0.500	CE	No	20.50	21.00	493,920	

I-5/Woodland Vicinity at Horseshoe Lake - Upgrade Pump System

Retrofit or replace existing pump and screen system. This system pumps water from the Lewis River into Horseshoe Lake to enable consistent flow.

		Federal Funds				
Start Date	Federal Fund Code		State Fund Code	State Funds	Local Funds	Total
2018	STP	403,368		0	8,232	411,600
	Project Totals	403,368		0	8,232	411,600
re Schedule						
Phase		1st	2nd	3rd	4th	5th & 6th
CN		0	411,600	0	0	0
Tota	6	0	411,600	0	0	0
	2018 re Schedule Phase CN	2018 STP Project Totals re Schedule Phase	Start DateFederalFund Code2018STP403,368Project Totals403,368re Schedule1stCN0	Start Date         Federal         Fund Code         State Fund Code           2018         STP         403,368           Project Totals         403,368           re Schedule         1st         2nd           CN         0         411,600	Start Date         Federal Fund Code         State Fund Code         State Funds         0           2018         STP         403,368         0         0           Project Totals         403,368         0         0           re Schedule         Ist         2nd         3rd           CN         0         411,600         0	Start DateFederal Fund CodeState Fund CodeState FundsLocal Funds2018STP403,36808,232Project Totals403,36808,232Phase1st2nd3rd4thCN0411,60000

#### 2017 to 2020

### (Project Funds to Nearest Dollar)

MPO/RTPO: RTC	Y Inside	N Outside	September 20, 2016
---------------	----------	-----------	--------------------

County:

Agency: WSDOT - SW

					Total Project					Total Est.	STIP
Func Cls	Project Number	PIN	STIP ID	lmp Type	Length	Environmental Type	RW Required	Begin Termini	End Termini	Cost of Project	Amend. No.

SR 14 Access Improvements

This project will make access improvements along the SR 14 corridor at 15th and 32nd Streets, and complete an access options study in the vicinity of 27th St.

Funding								
Phase	Start Date	Federal	Fund Code	Federal Funds	State Fund Code	State Funds	Local Funds	Total
RW	2017			0	CWA	100,000	0	100,000
RW	2018			0	CWA	1,300,000	0	1,300,000
CN	2018			0	CWA	4,900,000	0	4,900,000
		P	Project Totals	0		6,300,000	0	6,300,000
Expenditu	re Schedule							
I	Phase		1st		2nd	3rd	4th	5th & 6th
	RW		100,000	1,:	300,000	0	0	0
	CN		0	4,9	900,000	0	0	0
	Tota	s	100,000	6,2	200,000	0	0	0

#### 2017 to 2020

# (Project Funds to Nearest Dollar)

MPO/RTPO: RTC	Y Inside	N Outside	September 20, 2016
---------------	----------	-----------	--------------------

County:

Agency: WSDOT - SW

					Total Project					Total Est.	STIP
Func Cls	Project Number	PIN	STIP ID	lmp Type	Length	Environmental Type	RW Required	Begin Termini	End Termini	Cost of Project	Amend. No.
			-	21.		- 7			, Annual and	110,000	

SR 14 ATIS Infill; I-5 to Evergreen

Install fiber optic communication link, data stations and cameras.

			Federal Funds				
Phase	Start Date	Federal Fund Code		State Fund Code	State Funds	Local Funds	Total
PE	2018	CMAQ	67,000		0	23,000	90,000
CN	2019	CMAQ	752,500		0	257,500	1,010,000
		Project Totals	819,500		0	280,500	1,100,000
Expenditu	re Schedule						
I	Phase		1st	2nd	3rd	4th	5th & 6th
	PE		0	90,000	0	0	0
	CN		0	0	1,010,000	0	0
	Total	ls	0	90,000	1,010,000	0	0

#### 2017 to 2020

# (Project Funds to Nearest Dollar)

MPO/RTPO: RTC Y Inside N Outside September 20, 201	
--	--

County:

Agency: WSDOT - SW

					Total Project					Total Est.	STIP
Func Cls	Project Number	PIN	STIP ID	lmp Type	Length	Environmental Type	RW Required	Begin Termini	End Termini	Cost of Project	Amend. No.
14		401419A	401419A06	13	1.050	DCE	Yes	12.16	13.21	25,000,000	

SR 14/West Camas Slough Bridge - Bridge Widening

Widen and retrofit bridge.

Phase	Start Date	Federal	Fund Code	Federal Funds	State Fund Code	State Funds	Local Funds	Total
RW	2017			0	CWA	500,000	0	500,000
CN	2019			0	CWA	1,000,000	0	1,000,000
CN	2020			0	CWA	18,000,000	0	18,000,000
		Р	roject Totals	0		19,500,000	0	19,500,000
Expenditu	re Schedule							
F	Phase		1st		2nd	3rd	4th	5th & 6th
	RW		500,000		0	0	0	0
	CN		0		0	1,000,000	18,000,000	3,000,000
	Tota	s	500,000		0	1,000,000	18,000,000	3,000,000

#### 2017 to 2020

# (Project Funds to Nearest Dollar)

MPO/RTPO: RTC	Y Inside	N Outside	September 20, 2016

County:

Agency: WSDOT - SW

					Total Project					Total Est.	STIP
Fi Ci	nc Project s Number	PIN	STIP ID	lmp Type	Length	Environmental Type	RW Required	Begin Termini	End Termini	Cost of Project	Amend. No.
14		450012E	450012E06	21	0.240	DCE	No	4.66	4.90	2,070,700	

SR 500/112th Ave to I-205 - Add WB Auxiliary Lane

Extend two lane section on SR 500 WB ramp to I-205 NB on-ramp.

			Federal Funds				
Phase	Start Date	Federal Fund Code		State Fund Code	State Funds	Local Funds	Total
PE	2017	HSIP	229,632		0	9,568	239,200
CN	2019	STP	1,794,870		0	36,630	1,831,500
		Project Totals	2,024,502		0	46,198	2,070,700
Expenditu	re Schedule						
F	Phase	1st	t	2nd	3rd	4th	5th & 6th
	PE	239,200	)	0	0	0	0
	CN	C	)	0	1,831,500	0	0
	Total	s 239,200	)	0	1,831,500	0	0

#### 2017 to 2020

# (Project Funds to Nearest Dollar)

MPO/RTPO: RTC	Y Inside	N Outside	September 20, 2016

County:

Agency: WSDOT - SW

						Total Project					Total Est.	STIP
	unc Is	Project Number	PIN	STIP ID	lmp Type	Length	Environmental Type	RW Required	Begin Termini	End Termini	Cost of Project	Amend. No.
1	4		450018I	450018106	21	0.450	CE	No	5.45	6.00	759,155	

SR 500/4th Plain Blvd - Intersection Safety Improvements

This project will enhance the safety of the intersection to reduce the number of collisions.

			Federal Funds				
Phase	Start Date	Federal Fund Code		State Fund Code	State Funds	Local Funds	Total
PE	2019	HSIP	69,202		0	2,883	72,085
CN	2020	NHPP	673,329		0	13,741	687,070
		Project Totals	742,531		0	16,624	759,155
Expenditu	re Schedule						
	Phase		1st	2nd	3rd	4th	5th & 6th
	PE		0	0	72,085	0	0
	CN		0	0	0	687,070	0
	Tota	ls	0	0	72,085	687,070	0
	Tota	IS	0	0	72,085	687,070	

#### 2017 to 2020

# (Project Funds to Nearest Dollar)

MPO/RTPO: RTC	Y Inside	N Outside	September 20, 2016

County:

Agency: WSDOT - SW

					Total Project					Total Est.	STIP
Func Cls	Project Number	PIN	STIP ID	lmp Type	Length	Environmental Type	RW Required	Begin Termini	End Termini	Cost of Project	Amend. No.
14		450016S	450016S06	19	1.340	DCE	No	1.55	2.89	100,000	

SR 500/NE 42nd Ave and 54th Ave Intersections - Safety Evaluation

Evaluate alternatives and complete community outreach.

		Federal Funds				
Start Date	Federal Fund Code		State Fund Code	State Funds	Local Funds	Total
2017	HSIP	96,000		0	4,000	100,000
	Project Totals	96,000		0	4,000	100,000
re Schedule						
Phase	1st		2nd	3rd	4th	5th & 6th
PE	100,000		0	0	0	0
Tota	ls 100,000		0	0	0	0
	2017 re Schedule Phase PE	2017 HSIP Project Totals re Schedule Phase 1st PE 100,000	Start Date         Federal         Fund Code           2017         HSIP         96,000           Project Totals         96,000           re Schedule         100,000	Start Date         Federal         Fund Code         State Fund Code           2017         HSIP         96,000           Project Totals         96,000           re Schedule         Image: Comparison of the second se	Start Date         Federal Fund Code         State Fund Code         State Funds           2017         HSIP         96,000         0           Project Totals         96,000         0           re Schedule         Ist         2nd         3rd           PE         100,000         0         0	Start DateFederal Fund CodeState Fund CodeState FundsLocal Funds2017HSIP96,00004,000Project Totals96,00004,000re SchedulePhase1st2nd3rd4thPE100,000000

#### 2017 to 2020

# (Project Funds to Nearest Dollar)

MPO/RTPO: RTC	Y Inside	N Outside	September 20, 2016

County:

Agency: WSDOT - SW

						Total Project					Total Est.	STIP
	Func Cls	Project Number	PIN	STIP ID	lmp Type	Length	Environmental Type	RW Required	Begin Termini	End Termini	Cost of Project	Amend. No.
-	14		450018S	450018S06	21	0.400	CE	No	16.05	16.45	1,626,240	

SR 500/NE Robinson Rd and NE 3rd St. - Intersection Safety Improvements

Improve safety at two intersections.

			Federal Funds				
Phase	Start Date	Federal Fund Code		State Fund Code	State Funds	Local Funds	Total
PE	2019	HSIP	127,757		0	5,323	133,080
CN	2020	HSIP	1,463,297		0	29,863	1,493,160
		Project Totals	1,591,054		0	35,186	1,626,240
Expenditu	re Schedule						
I	Phase		1st	2nd	3rd	4th	5th & 6th
	PE		0	0	133,080	0	0
	CN		0	0	0	1,493,160	0
	Total	s	0	0	133,080	1,493,160	0

#### 2017 to 2020

# (Project Funds to Nearest Dollar)

MPO/RTPO: RTC	Y Inside	N Outside	September 20, 2016

County:

Agency: WSDOT - SW

Func Cls	Project Number	PIN	STIP ID	lmp Type	Total Project Length	Environmental Type	RW Required	Begin Termini	End Termini	Total Est. Cost of Project	STIP Amend. No.
16		450119A	450119A06	04	5.010	CE	No	0	5.01	6,000,000	

SR 501/I-5 to Port of Vancouver - Intersection and Profile Improvements

Remove high points in the roadway and reconstruct traffic signals to allow movement of large vehicles.

Phase	Start Date	Federal	Fund Code	Federal Funds	State Fund Code	State Funds	Local Funds	Total
PE	2017			0	CWA	1,000,000	0	1,000,000
CN	2019			0	CWA	300,000	0	300,000
CN	2020			0	CWA	4,700,000	0	4,700,000
		Pr	oject Totals	0		6,000,000	0	6,000,000
Expenditu	re Schedule							
F	Phase		1st		2nd	3rd	4th	5th & 6th
	PE		1,000,000		0	0	0	0
	CN		0		0	300,000	4,700,000	0
	Tota	s	1,000,000		0	300,000	4,700,000	0

#### 2017 to 2020

### (Project Funds to Nearest Dollar)

MPO/RTPO: RTC	Y Inside	N Outside	September 20, 2016

County:

Agency: WSDOT - SW

Func Cls	Project Number	PIN	STIP ID	lmp Type	Total Project Length	Environmental Type	RW Required	Begin Termini	End Termini	Total Est. Cost of Project	STIP Amend. No.
14	0503(031)	450317Q	450317Q06	44	8.200	CE	No	0.00	8.20	1,100,000	

SR 503 ATIS Infill-I/S Bypass; 4th Plain to Main St. and Signal Study

Infill with arterial VMS's, data stations, surveillance cameras & ethernet conversions. In addition, this project will fund an investigation of demandresponsive or adaptive signalized corridor between Fourth Plain Blvd. and NE 119th Street.

			Federal Funds				
Phase	Start Date	Federal Fund Code		State Fund Code	State Funds	Local Funds	Total
CN	2018	CMAQ	865,000		0	135,000	1,000,000
		Project Totals	865,000		0	135,000	1,000,000
Expenditu	re Schedule						
F	Phase	1	st	2nd	3rd	4th	5th & 6th
	CN	1,000,00	00	0	0	0	0
	Total	ls 1,000,00	00	0	0	0	0

#### 2017 to 2020

# (Project Funds to Nearest Dollar)

MPO/RTPO: RTC	Y Inside	N Outside	September 20, 2016
---------------	----------	-----------	--------------------

County:

Agency: WSDOT - SW

						Total Project					Total Est.	STIP
	unc Is	Project Number	PIN	STIP ID	lmp Type	Length	Environmental Type	RW Required	Begin Termini	End Termini	Cost of Project	Amend. No.
1	4		450317T	450317T06	44	8.200	CE	No	0	8.20	375,000	

SR 503, Fourth Plain to Main Street ITS Device Infill

Finalize the Southwest Region ITS plan's communications and ATIS device infill for the SR 503 corridor.

			Federal Funds				
Phase	Start Date	Federal Fund Code		State Fund Code	State Funds	Local Funds	Total
PE	2018	CMAQ	32,800		0	7,200	40,000
CN	2019	CMAQ	274,700		0	60,300	335,000
		Project Totals	307,500		0	67,500	375,000
Expenditu	re Schedule						
F	Phase		1st	2nd	3rd	4th	5th & 6th
	PE		0	40,000	0	0	0
	CN		0	0	335,000	0	0
	Tota	ls	0	40,000	335,000	0	0

#### 2017 to 2020

# (Project Funds to Nearest Dollar)

MPO/RTPO: RTC	Y Inside	N Outside	September 20, 2016

County:

Agency: WSDOT - SW

Fund Cls	Project Number	PIN	STIP ID	lmp Type	Total Project Length	Environmental Type	RW Required	Begin Termini	End Termini	Total Est. Cost of Project	STIP Amend. No.
14		450318R	450318R06	21	0.340	CE	No	4.33	4.67	713,880	

SR 503/Brush Prairie RR Xing - Bus and Truck Pullout Lanes

Build pullout lanes for school buses and Hazmat trucks to reduce the risk of rear end collisions.

			Federal Fund	5			
Phase	Start Date	Federal Fund Code		State Fund Code	State Funds	Local Funds	Total
CN	2018	STP(S)	562,01	0	0	11,470	573,480
		Project Totals	562,01	0	0	11,470	573,480
Expenditu	re Schedule						
I	Phase		1st	2nd	3rd	4th	5th & 6th
	CN		0	573,480	0	0	0
	Tota	ls	0	573,480	0	0	0

#### 2017 to 2020

# (Project Funds to Nearest Dollar)

MPO/RTPO: RTC	Y Inside	N Outside	September 20, 2016

County:

Agency: WSDOT - SW

					Total Project					Total Est.	STIP
Func Cls	Project Number	PIN	STIP ID	lmp Type	Length	Environmental Type	RW Required	Begin Termini	End Termini	Cost of Project	Amend. No.
14		450317M	450317M06	21	3.510	CE	No	4.58	8.09	2,254,770	

SR 503/NE 154th St to SR 502 - Median Barrier

Install center median barrier.

			Federal Funds				
Phase	Start Date	Federal Fund Code		State Fund Code	State Funds	Local Funds	Total
PE	2019	HSIP	168,590		0	7,025	175,615
		Project Totals	168,590		0	7,025	175,615
Expenditu	re Schedule						
F	Phase		1st	2nd	3rd	4th	5th & 6th
	PE		0	0	175,615	0	0
	CN		0	0	0	0	2,079,155
	Tota	ls	0	0	175,615	0	2,079,155

## 2017 to 2020

## (Project Funds to Nearest Dollar)

MPO/RTPO: RTC	Y Inside	N Outside	September 20, 2016
---------------	----------	-----------	--------------------

County:

Agency: WSDOT - SW

				Tota Proj					Total Est.	STIP
Fun Cls	C Project Number	PIN	STIP ID	lmp Leng Type	gth Environmental Type	RW Required	Begin Termini	End Termini	Cost of Project	Amend. No.
00		400018S	400018S06	21	CE	No	Various	Various	88,930	

SW Region/Regionwide Curve Warning Sign Update 2017-2019

Update curve signing.

			Federal Funds				
Phase	Start Date	Federal Fund Code		State Fund Code	State Funds	Local Funds	Total
PE	2017	HSIP	8,537		0	356	8,893
CN	2018	HSIP	78,436		0	1,601	80,037
		Project Totals	86,973		0	1,957	88,930
Expenditu	re Schedule						
Į	Phase	1:	st	2nd	3rd	4th	5th & 6th
	PE	8,89	3	0	0	0	0
	CN		0	80,037	0	0	0
	Tota	s 8,89	3	80,037	0	0	0

## 2017 to 2020

## (Project Funds to Nearest Dollar)

MPO/RTPO: RTC	Y Inside	N Outside	September 20, 2016

County:

Agency: WSDOT - SW

					otal roject				Total Est.	STIP
Func Cls	Project Number	PIN	STIP ID	lmp Le Type	ength Enviro Type	onmental RW Require	Begin ed Termini	End Termini	Cost of Project	Amend. No.
00		400018F	400018F06	21	CE	No	Various	Various	125,000	

SW Region/Regionwide High Friction Surface Installation 2019-2021

Install high-friction surface treatment on roadways throughout the Region.

			Federal Funds				
Phase	Start Date	Federal Fund Code		State Fund Code	State Funds	Local Funds	Total
PE	2019	HSIP	12,250		0	250	12,500
CN	2020	HSIP	110,250		0	2,250	112,500
		Project Totals	122,500		0	2,500	125,000
Expenditu	re Schedule						
F	Phase		1st	2nd	3rd	4th	5th & 6th
	PE		0	0	12,500	0	0
	CN		0	0	0	112,500	0
	Tota	s	0	0	12,500	112,500	0

## 2017 to 2020

## (Project Funds to Nearest Dollar)

MPO/RTPO: RTC	Y Inside	N Outside	September 20, 2016
---------------	----------	-----------	--------------------

County:

Agency: WSDOT - SW

					Total Project					Total Est.	STIP	<b>)</b>
Func Cls	Project Number	PIN	STIP ID	lmp Type	Length	Environmental Type	RW Required	Begin Termini	End Termini	Cost of Project	Ame No.	end.
00		400020R	400020R06	06		CE	No	Various	Various	100,000		

SW Region/Regionwide Shoulder Rumble Strip Installation 2019-2021

Install shoulder rumble strips on various routes within the Region.

			Federal Funds				
Phase	Start Date	Federal Fund Code		State Fund Code	State Funds	Local Funds	Total
PE	2019	HSIP	9,600		0	400	10,000
CN	2020	HSIP	88,200		0	1,800	90,000
		Project Totals	97,800		0	2,200	100,000
Expenditu	re Schedule						
F	Phase		1st	2nd	3rd	4th	5th & 6th
	PE		0	0	10,000	0	0
	CN		0	0	0	90,000	0
	Tota	s	0	0	10,000	90,000	0

## 2017 to 2020

## (Project Funds to Nearest Dollar)

MPO/RTPO: RTC	Y Inside	N Outside	September 20, 2016
---------------	----------	-----------	--------------------

County:

Agency: WSDOT - SW

_				Total Proje					Total Est.	STIP
Func Cls	Project Number	PIN	STIP ID	lmp Leng Type	h Environmental Type	RW Required	Begin Termini	End Termini	Cost of Project	Amend. No.
00		400017G	400017G06	04	CE	No	Various	Various	92,000	

SWR Regionwide Basic Safety - Guardrail 2017-2019

Address structurally deficient safety features.

			Federal Funds				
Phase	Start Date	Federal Fund Code		State Fund Code	State Funds	Local Funds	Total
PE	2017	HSIP	8,832		0	368	9,200
CN	2018	HSIP	81,144		0	1,656	82,800
		Project Totals	89,976		0	2,024	92,000
Expenditu	re Schedule						
1	Phase	1	st	2nd	3rd	4th	5th & 6th
	PE	9,2	00	0	0	0	0
	CN		0	82,800	0	0	0
	Total	s 9,2	00	82,800	0	0	0

## 2017 to 2020

## (Project Funds to Nearest Dollar)

MPO/RTPO: RTC	Y Inside	N Outside	September 20, 2016
---------------	----------	-----------	--------------------

County:

Agency: WSDOT - SW

	Func Cls	Project Number	PIN	STIP ID	Tota Pro Imp Len Type		RW Required	Begin Termini	End Termini	Total Est. Cost of Project	STIP Amend. No.
(	00		400017T	400017T06	06	CE	No	Varies	Varies	22,094	

SWR Regionwide Basic Safety - Signing 2017-2019

Update signing at various locations throughout the Region.

			Federal Funds				
Phase	Start Date	Federal Fund Code		State Fund Code	State Funds	Local Funds	Total
PE	2017	HSIP	2,010		0	84	2,094
CN	2018	HSIP	19,600		0	400	20,000
		Project Totals	21,610		0	484	22,094
Expenditu	re Schedule						
F	Phase	1s	st	2nd	3rd	4th	5th & 6th
	PE	2,09	4	0	0	0	0
	CN		0	20,000	0	0	0
	Tota	s 2,09	4	20,000	0	0	0

## 2017 to 2020

## (Project Funds to Nearest Dollar)

MPO/RTPO: RTC	Y Inside	N Outside	September 20, 2016
---------------	----------	-----------	--------------------

County:

Agency: WSDOT - SW

	Project Number	PIN	STIP ID	Project Imp Length Type	Environmental Type	RW Required	Begin Termini	End Termini	Total Est. Cost of Project	STIP Amend. No.
00		400019S	400019S06	06	CE	No	Various	Various	53,238	

SWR Regionwide Basic Safety - Signing 2019-2021

Replace existing deteriorating signs Region-wide.

			Federal Funds				
Phase	Start Date	Federal Fund Code		State Fund Code	State Funds	Local Funds	Total
PE	2019	HSIP	5,111		0	213	5,324
CN	2020	HSIP	46,956		0	958	47,914
		Project Totals	52,067		0	1,171	53,238
Expenditu	re Schedule						
F	Phase		1st	2nd	3rd	4th	5th & 6th
	PE		0	0	5,324	0	0
	CN		0	0	0	47,914	0
	Tota	ls	0	0	5,324	47,914	0

## 2017 to 2020

## (Project Funds to Nearest Dollar)

MPO/RTPO: RTC	Y Inside	N Outside	September 20, 2016
---------------	----------	-----------	--------------------

County:

Agency: WSDOT - SW

					otal roject				Total Est.	STIP
Func Cls	Project Number	PIN	STIP ID	lmp Le Type	ength Environmental Type	RW Required	Begin Termini	End Termini	Cost of Project	Amend. No.
00		400019G	400019G06	06	CE	No	Various	Various	221,500	

SWR Regionwide Basic Safety-Guardrail 2019-2021

Address guardrail deficiencies within Region.

			Federal Funds				
Phase	Start Date	Federal Fund Code		State Fund Code	State Funds	Local Funds	Total
PE	2019	HSIP	21,264		0	886	22,150
CN	2020	STP	195,363		0	3,987	199,350
		Project Totals	216,627		0	4,873	221,500
Expenditu	re Schedule						
1	Phase		1st	2nd	3rd	4th	5th & 6th
	PE		0	0	22,150	0	0
	CN		0	0	0	199,350	0
	Tota	s	0	0	22,150	199,350	0

## 2017 to 2020

## (Project Funds to Nearest Dollar)

MPO/RTPO: RTC	Y Inside	N Outside	September 20, 2016

County:

Agency: WSDOT - SW

Func Cls	Project Number	PIN	STIP ID	Total Projec Imp Length Type		RW Required	Begin Termini	End Termini	Total Est. Cost of Project	STIP Amend. No.
14	9999(739)	400016A	400016A06	28	CE	No	Various	Various	714,933	

SWR Regionwide Curb Ramps - ADA Compliance

Install or upgrade ADA curb ramps throughout the Region.

			Federal Funds				
Phase	Start Date	Federal Fund Code		State Fund Code	State Funds	Local Funds	Total
CN	2017	STP	476,301		0	9,721	486,022
		Project Totals	476,301		0	9,721	486,022
Expenditu	re Schedule						
F	Phase		1st	2nd	3rd	4th	5th & 6th
F	Phase CN	486,		<b>2nd</b> 0	<b>3rd</b> 0	<b>4th</b> 0	<b>5th &amp; 6th</b> 0

## 2017 to 2020

## (Project Funds to Nearest Dollar)

MPO/RTPO: RTC	Y Inside	N Outside	September 20, 2016
---------------	----------	-----------	--------------------

County:

Agency: WSDOT - SW

					otal roject				Total Est.	STIP
Fund Cls	Project Number	PIN	STIP ID	lmp Le Type	ength Environmental Type	RW Required	Begin Termini	End Termini	Cost of Project	Amend. No.
00		400018A	400018A06	21	CE	No	Various	Various	512,500	

SWR Regionwide Curb Ramps - ADA Compliance 2017-2019

Address curb ramps to meet ADA compliance.

Phase	Start Date	Federal Fund Code	Federal Funds	State Fund Code	State Funds	Local Funds	Total
PE	2017	STP	43,200	State I und Code	0	1,800	45,000
ΓL	2017	SIF	43,200		0	1,000	45,000
CN	2018	STP	237,521		0	4,847	242,368
CN	2019	STP	220,629		0	4,503	225,132
		Project Totals	501,350		0	11,150	512,500
Expenditu	re Schedule						
F	Phase	15	st	2nd	3rd	4th	5th & 6th
	PE	45,00	0	0	0	0	0
	CN		0 2	242,369	225,132	0	0
	Tota	ls 45,00	0 2	242,369	225,132	0	0

## 2017 to 2020

## (Project Funds to Nearest Dollar)

MPO/RTPO: RTC	Y Inside	N Outside	September 20, 2016
---------------	----------	-----------	--------------------

County:

Agency: WSDOT - SW

					Total Project					Total Est.	STIP
Func Cls	Project Number	PIN	STIP ID	lmp Type	Length	Environmental Type	RW Required	Begin Termini	End Termini	Cost of Project	Amend. No.
00		400020A	400020A06	21		CE	No	Various	Various	225,000	

SWR Regionwide Curb Ramps - ADA Compliance 2019-2021

Address curb ramps to meet ADA compliance.

			Federal Funds				
Phase	Start Date	Federal Fund Code		State Fund Code	State Funds	Local Funds	Total
PE	2019	STP	36,000		0	1,500	37,500
CN	2020	STP	183,750		0	3,750	187,500
		Project Totals	219,750		0	5,250	225,000
Expenditu	re Schedule						
I	Phase		1st	2nd	3rd	4th	5th & 6th
	PE		0	0	37,500	0	0
	CN		0	0	0	187,500	0
	Tota	s	0	0	37,500	187,500	0

## 2017 to 2020

## (Project Funds to Nearest Dollar)

MPO/RTPO: RTC	Y Inside	N Outside	September 20, 2016
---------------	----------	-----------	--------------------

County:

Agency: WSDOT - SW

					otal oject				Total Est.	STIP
Func Cls	Project Number	PIN	STIP ID	lmp Le Type	ength Environmental Type	RW Required	Begin Termini	End Termini	Cost of Project	Amend. No.
00		400018R	400018R06	21	CE	No	Various	Various	100,000	

SWR Regionwide Safety - Shoulder Rumble Strips Phase II

Install shoulder rumble strips throughout SW Region.

Phase	Start Date	Federal Fund Code	Federal Funds	State Fund Code	State Funds	Local Funds	Total
PE	2017	HSIP	9,600		0	400	10,000
CN	2018	HSIP	88,200		0	1,800	90,000
		Project Totals	97,800		0	2,200	100,000
Expenditu	re Schedule						
I	Phase	1	st	2nd	3rd	4th	5th & 6th
	PE	10,0	00	0	0	0	0
	CN		0	90,000	0	0	0
	Total	ls 10,0	00	90,000	0	0	0

## 2017 to 2020

## (Project Funds to Nearest Dollar)

MPO/RTPO: RTC	Y Inside	N Outside	September 20, 2016

County:

Agency: WSDOT - SW

					Total Proje	ct				Total Est.	STIP
	Func Cls	Project Number	PIN	STIP ID	Imp Lengt Type	h Environmental Type	RW Required	Begin Termini	End Termini	Cost of Project	Amend. No.
(	00		400016E	400016E06	06	CE	No	Various	Various	30,208	

SWR Various Locations - Upgrade Electrical Services

Upgrade outdated and deficient electrical services to current standards.

		F	ederal Funds				
Phase	Start Date	Federal Fund Code	Sta	te Fund Code	State Funds	Local Funds	Total
PE	2017		0	CWA	12,255	0	12,255
CN	2018		0	CWA	17,953	0	17,953
		Project Totals	0		30,208	0	30,208
Expenditu	re Schedule						
I	Phase	1st	2r	nd	3rd	4th	5th & 6th
	PE	12,255		0	0	0	C
	CN	0	17,95	53	0	0	C
	Total	s 12,255	17,9	53	0	0	0
		F	ederal Funds				

		State Funds	Local Funds	Total
Agency Totals for WSDOT - SW	37,808,603	31,830,208	1,404,450	71,043,261

# **APPENDICES**

APPENDIX A: Major Project List APPENDIX B: CMAQ Air Quality Projects APPENDIX C: Public Comments APPENDIX D: 2017-2020 TIP Project Analysis Appendices

## **APPENDIX A: Major Project List**

## Introduction

Federal regulation requires that the status of major projects from the preceding TIP be provided in the current TIP document. Given that the TIP is developed in late summer, an estimate of project development is made based on current plans and status may change before the end of the calendar year. The following provides a summary of estimated project status from the 2016-2019 TIP:

In addition, RTC develops an annual list of all projects that have obligated federal funds in the preceding year. This annual listing of obligated projects will be prepared and published on the RTC website no later than March 31st of each year.

#### Table 6: Major Projects from 2016-2019 TIP That Were Implemented (Obligated)

Funding Program	Agency	Project Name	Phase	Federal Funds	State Funds	Local Funds	Total Funds
HSIP	WSDOT	I-5/NB Off Ramp at Fourth Plain	CN	\$471,500		\$9,600	\$481,100
CMAQ	Clark County	Working to Refine IntelliGent Highway Transp.	PE	\$685,400		\$234,600	\$920,000
CMAQ	WSDOT	Vancouver Urban ITS Device Infill	CN	\$651,900		\$143,100	\$795,000
CMAQ	Vancouver	Main St. – Columbia St. Traffic Signal	CN	\$855,000		\$133,000	\$988,000
STP-UL	Vancouver	NE 18th Street, Four Seasons to $136^{th}$ Av.	CN	\$4,000,000		\$7,000,000	\$11,000,000

(PE) Preliminary Engineering, (RW) Right of Way, and (CN) Construction

#### Table 7: Major Projects from 2016-2019 TIP That Were Delayed

Funding Program	Agency	Project Name	Phase	Federal Funds	State Funds	Local Funds	Total Funds
SRTS	Washougal	Jemtegaard Trail Improvements	CN	\$451,000			\$451,000

(PE) Preliminary Engineering, (RW) Right of Way, and (CN) Construction

Funding Program	Agency	Project Name	Phase	Federal Funds	State Funds	Local Funds	Total Funds
STP-UL	Clark County	Highway 99 Pedestrian/Bicycle Improvements	PE	\$100,000			\$100,000
CMAQ	Vancouver	BRT Corridor Fort Vancouver Way Sidewalks	PE	\$108,000		\$17,000	\$125,000
STP-UL	Vancouver	NE $18^{\rm th}$ Street, Four Seasons to $136^{\rm th}$ Av.	CN	\$4,000,000		\$7,000,000	\$11,000,000
Enhancement	Vancouver	Vancouver Waterfront Trail	CN	\$600,000		\$674,068	\$1,274,068

Table 8: Federally Funded Pedestrian and Bicycle Project from the 2016-2019 TIP That Were Obligated

(PE) Preliminary Engineering, (RW) Right of Way, and (CN) Construction

## **APPENDIX B: CMAQ Air Quality Projects**

## Introduction

The following list of projects is seeking CMAQ funding within the 2017-2020 Transportation Improvement Program for Clark County. This section identifies the air quality benefits for each project by providing a preliminary quantitative air quality analysis for each project.

#### Table 9: CMAQ Air Quality Project Status

Agency	Project Title	Project Description	Air Quality Benefits (kg per day)			
Agency			СО	НС	NOx	
Battle Ground	Small City ATMAS	Expansion of the Clark County's ATMS license, update traffic controllers, installation of wireless radios to connect to existing fiber system, and installation of cameras within cities of Battle Ground, Camas, and Washougal.	-30.659	-3.152	7.125	
C-TRAN	Open Trip Planner and Alerts System	Implement multimodal regional trip planner and mapping system. The project also includes passenger alert information system.	-14.058	-1.386	-1.188	
C-TRAN	Hybrid Buses	Replace 4 to 5 buses with diesel/electric hybrid buses.	-1.141	-0.355	1.072	
C-TRAN	Hybrid Buses	Expansion of 6 to 7 new diesel/electric hybrid buses	-10.773	-19.893	-92.120	
C-TRAN	Mill Plain TSP Phase II	Transit Signal Priority from Fisher Landing to Downtown Vancouver.	-10.544	-1.131	.0732	
Clark County	Signal Time, Evaluation, Verification and Enhancement	Analyze traffic operations using collected data to improve traffic signal timing on Padden Parkway, Highway 99, NE 99th St., 139th St., and Tenny/134th St. corridors. Project includes installation of additional Bluetooth readers and methodology of evaluation.	-129.091	-13.273	30.000	
Clark County	Working to Refine Intelligent Highway Transportation	Adaptive signals on NE 139 <sup>th</sup> St. between NW $2^{nd}$ Av. and NE $20^{th}$ Av.	-22.591	-2.323	5.250	
Clark County	Signal Time, Evaluation, Verification and Enhancement Phase 2	Add ITS devices to additional county intersections, develop performance reports and improve connection to regional data warehouse.	-10.005	-1.029	2.325	
Vancouver	Fourth Plain Subarea Sidewalk Infill Project	Construct sidewalks to improve pedestrian facilities along Neals Lane and Rossiter Lane in the vicinity of Fourth Plain Boulevard.	-1.098	-0.093	-0.073	
Vancouver	Main StColumbia St. Traffic Signal Integration	Install conduits and fiber optic cables, add bike lane facilities, integrate traffic signals, and coordinate signal timing. Includes	-41.960	-4.310	9.750	

		before and after study.			
Vancouver	BRT Corridor Fort Vancouver Way/Mcloughlin Sidewalk Infill and Pedestrian Signal	Sidewalks and curb ramps on west side of Ft. Vancouver Way and at McLoughlin/G Street. HAWK signal in near Clark College.	-1.142	-0.096	-0.076
Vancouver	Mill Plain Blvd. Arrival on Green Improvement	Install signal equipment on Mill Plain between Andresen Rd. and 155 <sup>th</sup> Av. to improve signal coordination.	-24.205	-2.489	5.625
WSDOT	SR-503, Fourth Plain to SR-502 Device Infill	Finalize the communications and ATIS device infill for the SR-503 corridor.	-23.640	-19.715	-20.094
WSDOT	Vancouver ITS Device Infill	This project would finalize the installation of traffic surveillance cameras and traffic detection within the I-5, I-205, and SR-14 corridors.	-10.690	-0.879	-1.825
WSDOT	SR-503 ATIS Infill-I/S Bypass; 4 <sup>th</sup> Plain to Main St. and Signal Study	ATIS infill with VMS's, data stations, cameras and Ethernet conversions. In addition, this project will fund an investigation of demand-responsive or adaptive signalized corridor between Fourth Plain and NE 119 <sup>th</sup> St.	-5.345	-0.040	-0.452
WSDOT	SR-14 ATIS Infill; I-5 to Evergreen	Provide fiber optic communication connection, data stations, and traffic surveillance cameras.	-10.690	-0.879	-1.825
WSDOT	Centralized Signal System- Joint ATMS*	Migration of WSDOT to regional centralized signal system.	NA	NA	NA
WSDOT	Centralized Signal System Enhancement	Expand/enhance ATMS capabilities at various intersections within WSDOT's signalized principal arterial corridors.	-67.773	-6.968	15.750

\* The Centralized Signal System project will provide an air quality benefit, but a reliable quantitative evaluation would be difficult to complete.

## **APPENDIX C: Public Comments**

## Introduction

Citizens and appropriate parties were provided a reasonable opportunity to comment on the 2017-2020 Transportation Improvement Program (TIP) through a public involvement process. This process includes a minimum of a 30 day public comment period that was held from August 31, 2016 until October 4, 2016. Public comment period concluded with testimony at the October 4, 2016 RTC Board meeting. The draft TIP document and project information was made available during the public comment period. The attached table includes all comments received along with RTC staff responses:

#### Table 10: Public Comments

Project	Support Project	Comment	Staff Response
SR-14, I-205 to 164 <sup>th</sup> Av.	Yes	Wanted to know why the project was not included in the TIP?	Staff explained how projects become funded and invited the citizen to contact WSDOT and their legislative representatives to express support for the project.

Appendices

## **APPENDIX D: 2017-2020 TIP Project Analysis**

## Introduction

Appendix D provides an overview of the projects included in the 2017-2020 TIP including project type, spending by project type, and project locations.

## **Projects by Type**

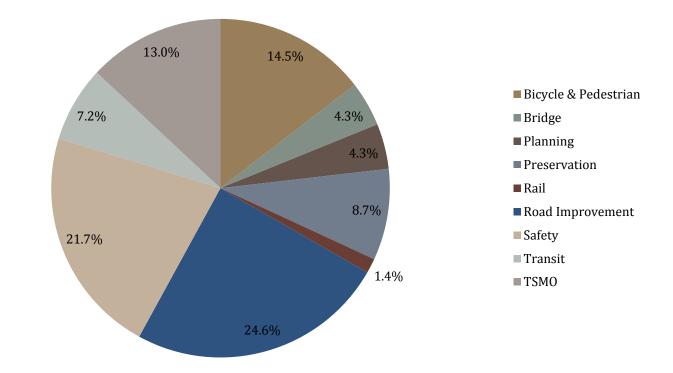
The projects in the TIP have been classified by the primary project type to represent the number and dollars associated with different types of projects. The difficulty is that most projects include multiple project types, and for the purpose of this analysis only the primary project type is included. Projects are classified by the following project types:

- Bicycle & Pedestrian: This includes standalone projects that primarily encourage walking and bicycling. This can include sidewalks, bicycle lanes, paths, improved pedestrian crossing, etc.
- Bridge: This represents all work that is accomplished on bridges. This can include new bridge construction, bridge replacement, repair, and painting.
- Planning: This is about preparing, analyzing, and implementing studies and plans to improve the transport systems.
- Preservation: This represents a proactive approach in maintaining the existing transportation system. This can include pavement overlay, pavement repair, and transit preventative maintenance.
- Rail: This represents movement of goods by way of wheeled vehicles running on rails. This would include improvements to BNSF rail line and associated spurs.
- Road Improvement: This represents an improvement that enhances a roadway for motor vehicles. This can include road widening, reconstruction, intersection improvements, and other geometric improvements.
- Safety: This represents improvements to the transportation system that are primarily intended to reduce the risk of a collision. This could include intersection improvements, signage, lane markings, and guardrail.

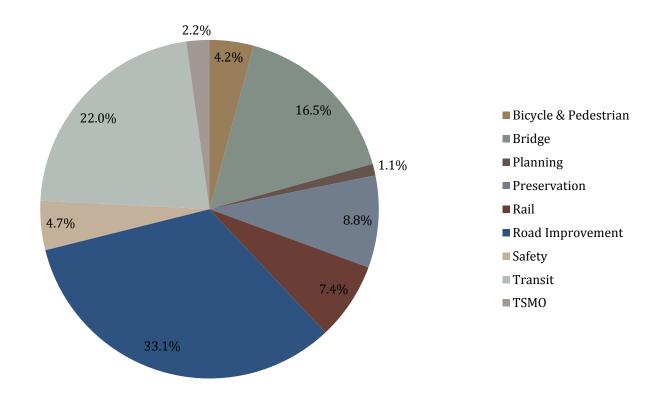
- Transit: This includes all capital and planning projects of the public transit service which C-TRAN provides within Clark County.
- TSMO: Transportation System Management and Operations are low-cost projects that are implemented to optimize the performance of existing transportation systems. These projects often include technology based improvements such as traffic detection and signal improvements.

	Number of	% of	Total	% of Total
Project Type	Projects	Projects	Programmed	Programmed
<b>Bicycle &amp; Pedestrian</b>	10	15%	\$9,111,524	4%
Bridge	3	4%	\$36,174,568	17%
Planning	3	4%	\$2,491,330	1%
Preservation	6	9%	\$19,237,069	9%
Rail	1	1%	\$16,300,000	7%
Road Improvement	17	25%	\$72,641,290	33%
Safety	15	22%	\$10,283,102	5%
Transit	5	7%	\$48,153,000	22%
TSMO	9	13%	\$4,926,125	2%
Total	69	100%	\$219,318,008	100%

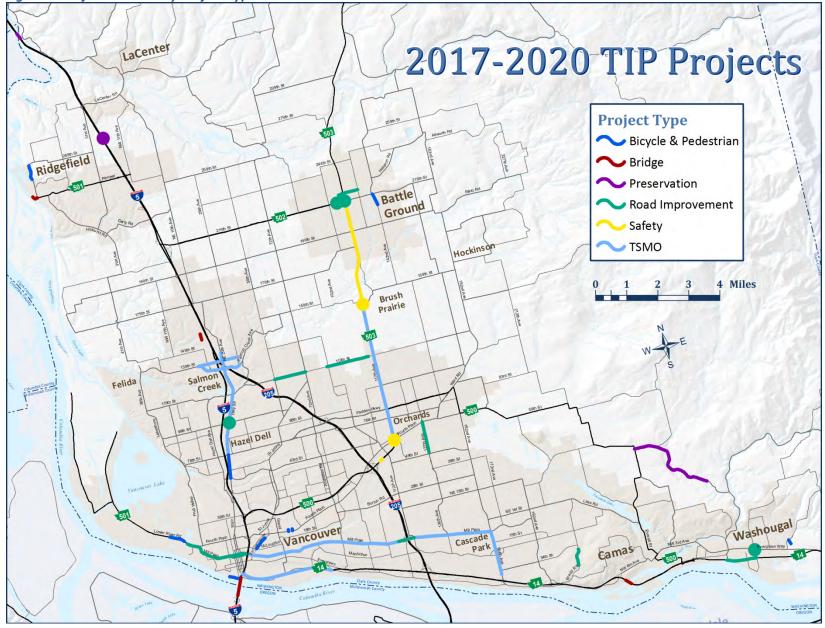
#### Table 11: Projects by Type







## *Figure 6: Percentage of Dollars Programmed by Project Type (Total Programmed \$219.3 million)*



2017-2020 Transportation Improvement Program